

DISPLAY THIS CARD ON PRINCIPAL FRONTAGE OF WORK

# CITY OF PORTLAND

MAR 3 2011

PERMIT

# BUILDING PERWIT

This is to certify that

City of Portland/Montgomery Design

Located At 56 COMMERCIAL

PERMIT #2011-02-402

has permission to

Install Signage for Bell Buoy Park

provided that the person or persons, firm or corporation accepting this permit shall comply with all of the provisions of the Statues of Maine and of the Ordinances of the City of Portland regulating the construction, maintenance and use of the buildings and structures, and of the application on file in the department.

Notification of inspection and written permission procured before this building or part thereof is lathed or otherwise closed-in. 48 HOUR NOTICE IS REQUIRED.

A final inspection must be completed by owner before this building or part thereof is occupied. If a certificate of occupancy is required, it must be procured prior to occupancy.

**Fire Prevention Officer** 

(Code Enforcement Officer / Plan Reviewer

THIS CARD MUST BE POSTED ON THE STREET SIDE OF THE PROPERTY.

PENALTY FOR REMOVING THIS CARD.

City of Portland, Main 889 Congress Street, 0410	_	_	-	·	Triscold.	GIFFE
Job No: 2011-02-402-SIGN	Date Applied: 2/10/2011		CBL: 444 A - 001 - 00	1	MAR 3	2011
Location of Construction: 56 COMMERCIAL	Owner Name: CITY OF PORTLAND		Owner Address: 389 CONGRESS ST PORTLAND, ME - MAINE 04101		CITY OF PO	Phone: RTLAND
Business Name: Contractor Name:  Montgomery Design – Jack Vreeland		Contractor Address: with Casco Bay Estuary Partnership PO Box 9300 – Portland, ME 04101			Phone: 879-9152	
Lessee/Buyer's Name: Phone:		Permit Type: SIGN - PERM - Signage - Permanent			Zone: WCZ	
Past Use:	Proposed Use:		Cost of Work:			CEO District:
Bell Buoy Park	Same: Bell Buoy Part educational signage	k – to add	Fire Dept:	Approved Denied N/A		Inspection: Use Group: N/A Type: Sign  IB C 2001 Stenature:
Proposed Project Descripti Bell Buoy Park – add education			Pedestrian Activ	ities District (P.A	A.D.)	U
Permit Taken By:			•	Zoning App		
1. This permit application Applicant(s) from mee Federal Rules. 2. Building Permits do not septic or electrial work 3. Building permits are wowithin six (6) months of False informatin may it permit and stop all work  mereby certify that I am the owner of electric or each of the code (see application is issued, I certify that enforce the provision of the code (see application of the code (see application of the code (see application of the code).	ting applicable State and of include plumbing, include plumbing, include include plumbing, included in the date of issuance. Invalidate a building include it is authorized agent and I agree the code official's authorized re	Shoreland Wetland Flood Zo Subdivis Site Plan Maj Date: CERTIF or that the prope to conform to	Min MM  Min MM  CATION 2  CONTROL OF THE MAN AND THE M	his jurisdiction. In ac	Not in Dis  Does not F  Requires F  Approved  Approved  Denied  Date:  Ordered  Approved  Date:	t or Landmark Require Review Review w/Conditions  uthorized by k described in
IGNATURE OF APPLICA	NIT A	DDRESS		D		PHONE
MATURE OF AFFLICA	AI AI	DDVE99		D.F	ZIE.	FHUNE

and a

## Signage/Awning Permit Application

If you or the property owner owes real estate or personal property taxes or user charges on any property within the City, payment arrangements must be made before permits of any kind are accepted.

	or's Chart, Block	& Lot	Owner:	Telephone:
CATASSE CAL	Block#			1 0.00
	Α		City of Portland	
essee/Buy	er's Name (If Appli	cable)	Contractor name, address & telephone:	Total s.f. of signage x \$2.00
			Casco Bay Estuary Partnership	Per s.f. plus \$30.00/\$65.00 For H.D. signage= Total \$144+75
			USM Muskie School, PO Box 9300	Fee: \$
			Wishcamper Center, 34 Bedford St.	Awning Fee= cost of work
			Portland, ME 04101-9300 (207) 780-4820	Total Fee: \$ \$219
Who should	we contact when t	he permit is rea	Jack Vreeland/ dy: <u>Montgomery Design</u> phone: 20	7-879-9152
				`
			feet): Length: Height Single Tenant or Multi Tenant Lot	
	- \	<del></del>		
	hat was prior use:			
Proposed U	se: Educational F	aricis		<u></u>
Informatio	n on proposed sig	n(s): See att:	ached for content and sizes	
Freestand	ling (e.g., pole) sign	? Yes	No Dimensions proposed:	Height from grade:
Bldg. wal	l sign? (attached to	bldg) Yes	No Dimensions proposed:	
_		v -	No Dimensions proposed: wring backlit? Yes No f awning: Depth: mark or symbol on it? Yes No s, message, trademark or symbol: s.	-CFIVE
Proposed a	wning? Yes	No Is a	wning backlit? Yes No	AFOL.
To there a	awning:	Length of	r awning: Depth:	the
If ves. tot	al s.f. of panels w/	communication	s. message, trademark or symbol:	E FER 10 2011
	p,			
<i>j</i>			mitted sign(s):	in a Inspering
Informatio:	n on existing and	previously per		- ilding . anallie
I <b>nformatio</b> Freestand	n on existing and ling (e.g., pole) sign	. Yes	No Dimensions:	of Building Maine
Information Freestand Bldg. wal	n on existing and ling (e.g., pole) sign l sign? (attached to	? Yes bldg) Yes	No Dimensions: No Dimensions:	Dept. of Building Maine City of Portland Maine
Information Freestand Bldg. wal	n on existing and ling (e.g., pole) sign l sign? (attached to	? Yes bldg) Yes	No Dimensions:	E. FEB TU Dept. of Building Inspection  Dept. of Portland Maine  City of Portland
Information Freestand Bldg. wal Awning?	n on existing and ling (e.g., pole) sign l sign? (attached to Yes No	? Yes bldg) Yes Sq. ft. ar	No Dimensions:  No Dimensions:  rea of awning w/communication:	
Freestand Bldg. wal Awning?	n on existing and ling (e.g., pole) sign I sign? (attached to Yes No th and building sk	Pyes bldg) Yes Sq. ft. ar	No Dimensions:  No Dimensions:  rea of awning w/communication:  exactly where existing and new signage is	located must be provided.
Information Freestance Bldg. wal Awning?	n on existing and ling (e.g., pole) sign I sign? (attached to Yes No th and building sk	Pyes bldg) Yes Sq. ft. ar	No Dimensions:  No Dimensions:  rea of awning w/communication:	located must be provided.
Information Freestand Bldg. wal Awning? A site sketc	n on existing and ling (e.g., pole) sign l sign? (attached to Yes No th and building sk ad/or pictures of	P Yes Sq. ft. and tetch showing proposed sign	No Dimensions:  No Dimensions:  rea of awning w/communication:  exactly where existing and new signage is age and existing building are also required	located must be provided.
Freestand Bldg. wal Awning? A site sketo Sketches ar	n on existing and ling (e.g., pole) sign! sign? (attached to Yes No h and building skad/or pictures of hmit all of the	Pyes Sq. ft. ar setch showing proposed sign	No Dimensions: No Dimensions: ea of awning w/communication: exactly where existing and new signage is age and existing building are also required outlined in the Sign/Awning Appli	located must be provided.
Information Freestand Bldg. wal Awning?  A site sketce Sketches an Please su Failure to	n on existing and ling (e.g., pole) sign? (attached to Yes No h and building skind/or pictures of bmit all of the do so may res	bldg) Yes Sq. ft. ar setch showing proposed sign information the au	No Dimensions: No Dimensions: ea of awning w/communication: exactly where existing and new signage is age and existing building are also required outlined in the Sign/Awning Applitomatic denial of your permit.	located must be provided ication Checklist.
Information Freestance Bldg. wal Awning? A site sketce Sketches an Please su Failure to	n on existing and ling (e.g., pole) sign l sign? (attached to Yes No h and building sked/or pictures of bmit all of the do so may resure the City full	Yes Sq. ft. ar setch showing proposed sign information that in the auty understands the setch showing information that in the auty understands the setch showing information that in the setch showing information that is the setch showing that is the setch showing information that is the setch showing that is the setch showing information that is the setch showing that is the setch showing that is the setch showing information that is the setch showing that it is the setch showing that it is the setch showing that it is the setch showing the setch showing that it is the setch showing the setch showing that it is the setch showing that it is the setch showing the setch showing that it is the setch showing th	No Dimensions:  No Dimensions:  rea of awning w/communication:  exactly where existing and new signage is age and existing building are also required outlined in the Sign/Awning Applitumatic denial of your permit.  the full scope of the project, the Planning and I	located must be provided.  cation Checklist.  Development Department may request
Freestand Bldg. wal Awning? A site skete Eketches ar Please su Failure to ditional in	n on existing and ling (e.g., pole) sign? (attached to Yes No h and building sked/or pictures of bmit all of the do so may resure the City full formation prior to	Yes Sq. ft. ar setch showing proposed sign information wilt in the au y understands the issuance of	No Dimensions: No Dimensions: ea of awning w/communication: exactly where existing and new signage is age and existing building are also required outlined in the Sign/Awning Applitumatic denial of your permit.  The full scope of the project, the Planning and I a permit. For further information visit us on-life	located must be provided.  cation Checklist.  Development Department may request
Information Freestand Bldg. wal Awning?  A site sketch Sketches an Please su Failure to In order to ladditional in	n on existing and ling (e.g., pole) sign l sign? (attached to Yes No h and building sked/or pictures of bmit all of the do so may resure the City full	Yes Sq. ft. ar setch showing proposed sign information wilt in the au y understands the issuance of	No Dimensions: No Dimensions: ea of awning w/communication: exactly where existing and new signage is age and existing building are also required outlined in the Sign/Awning Applitumatic denial of your permit.  The full scope of the project, the Planning and I a permit. For further information visit us on-life	located must be provided.  cation Checklist.  Development Department may request
Information Freestance Bldg. wal Awning? A site sketce Sketches an Please su Failure to In order to I additional in Building Ins	n on existing and ling (e.g., pole) sign I sign? (attached to Yes No h and building sked/or pictures of bmit all of the do so may respectively that I am the Own I sign? (by that I am the Own I sign?)	Sq. ft. ar sq. ft. ft. ar sq. ft. ft. ft. ft. ft. ft. ft. ft. ft. ft	No Dimensions: No Dimensions: rea of awning w/communication: exactly where existing and new signage is age and existing building are also required outlined in the Sign/Awning Applitationatic denial of your permit.  The full scope of the project, the Planning and I a permit. For further information visit us on-lift or call 874-8703.  The named property, or that the owner of record authors.	located must be provided.  cation Checklist.  Development Department may request ine at www.portlandmaine.gov, stop by the corizes the proposed work and that I have been
Information Freestance Bldg. wal Awning? A site sketce Sketches an Please su Failure to additional in Building Ins Thereby certical	n on existing and ling (e.g., pole) sign I sign? (attached to Yes No had building skind/or pictures of bmit all of the do so may result formation prior to pections office, roof the owner to make the owner the owner to make the owner to make the owner to make the owner the owner to make the owner the o	Sq. ft. ar sq. ft. ft. ar sq. ft. ft. ft. ft. ft. ft. ft. ft. ft. ft	No Dimensions:	located must be provided.  ication Checklist.  Development Department may request ine at www.portlandmaine.gov, stop by the corizes the proposed work and that I have been applicable laws of this jurisdiction. In addition,
Information Freestance Bldg. wal Awning? A site sketce Sketches an Please su Failure to In order to I additional in Building Ins I hereby certical thorized by I permit for v	n on existing and ling (e.g., pole) sign I sign? (attached to Yes No had building sket of pictures of had or pictures of homit all of the do so may respectively that I am the Own the owner to make the owner the owner to make the owner the own	Synta and setch showing proposed sign information wilt in the augustate of the issuance of the issuance of the issuance of the issuance of the augustation as application is issuance is application is issuance of a polication is issuance of the sapplication is issuance of the augustation as application is issuance of the augustation is augustation in the augustation in the augustation is augustation in the augustation in the augustation is augustation in the augustation	No Dimensions:	located must be provided.  cation Checklist.  Development Department may request ine at www.portlandmaine.gov, stop by the corizes the proposed work and that I have been applicable laws of this jurisdiction. In addition, presentative shall have the authority to enter all
Information Freestance Bldg. wal Awning? A site sketce Sketches an Please su Failure to In order to I additional in Building Ins I hereby certical thorized by I permit for v	n on existing and ling (e.g., pole) sign I sign? (attached to Yes No had building sket of pictures of had or pictures of homit all of the do so may respectively that I am the Own the owner to make the owner the owner to make the owner the own	Synta and setch showing proposed sign information wilt in the augustate of the issuance of the issuance of the issuance of the issuance of the augustation as application is issuance is application is issuance of a polication is issuance of the sapplication is issuance of the augustation as application is issuance of the augustation is augustation in the augustation in the augustation is augustation in the augustation in the augustation is augustation in the augustation	No Dimensions:	located must be provided.  cation Checklist.  Development Department may request ine at www.portlandmaine.gov, stop by the corizes the proposed work and that I have been applicable laws of this jurisdiction. In addition, presentative shall have the authority to enter all



# Signage/Awning Permit Application Checklist

All of the following information is required and must be submitted. Checking off each item as you prepare your application package will ensure your package is complete and will help to expedite the permitting process.

X	Certificate of Liability listing the City as additional insured if any portion of the sign abuts or encroaches on any public right of way, or can fall into any public right of way.
X	Letter of permission from the owner indicating the permissions granted and the tenant/space building frontage.
<b>(X</b> )	A sketch plan of lot indicating location of buildings, driveways and any abutting streets or rights of way lengths of building frontages, street frontages and all existing setbacks. Please indicate on the plan all existing and proposed signs with their dimensions and specific locations. Be sure to include distance from the ground and building façade dimensions for any signage attached to the building.
X	A sketch or photo of any proposed sign(s) indicating content, dimensions, materials, source of illumination construction method as well as specifics of installation/attachment.
	Certificate of flammability required for awning or canopy.
	A UL# is required for lighted signs at the time of final inspection.
	Pre-application questionnaire completed and attached.
	Photos of existing signage
X	Details for sign fastening, attachment or mounting in the ground.

Permit fee for signage or awning-with-signage: \$30.00 plus \$2.00 per square foot of sign.

Permit fee for awning-without-signage is based on cost of work: \$30.00 for the first \$1,000.00, \$10.00 per additional \$1,000.00 of cost.

Base application fee for any Historic District signage is \$65.00.



# Signage/Awning Permit Application Checklist

All of the following information is required and must be submitted. Checking off each item as you prepare your application package will ensure your package is complete and will help to expedite the permitting process.

Base a	oplication fee for any Historic District signage is \$65.00.				
Permit fee for awning-without-signage is based on cost of work: \$30.00 for the first \$1,000.00, \$10.00 per additional \$1,000.00 of cost.					
Permit fee for signage or awning-with-signage: \$30.00 plus \$2.00 per square foot of sign.					
X	Details for sign fastening, attachment or mounting in the ground.				
	Photos of existing signage				
	Pre-application questionnaire completed and attached.				
	A UL# is required for lighted signs at the time of final inspection.				
	Certificate of flammability required for awning or canopy.				
₩	A sketch or photo of any proposed sign(s) indicating content, dimensions, materials, source of illumination, construction method as well as specifics of installation/attachment.				
<b>(X</b> )	A sketch plan of lot indicating location of buildings, driveways and any abutting streets or rights of way, lengths of building frontages, street frontages and all existing setbacks. Please indicate on the plan all existing and proposed signs with their dimensions and specific locations. Be sure to include distance from the ground and building façade dimensions for any signage attached to the building.				
<b>X</b> )	Letter of permission from the owner indicating the permissions granted and the tenant/space building frontage.				
X	Certificate of Liability listing the City as additional insured if any portion of the sign abuts or encroaches on any public right of way, or can fall into any public right of way.				

# Cin S

## Signage/Awning Permit Application

If you or the property owner owes real estate or personal property taxes or user charges on any property within the City, payment arrangements must be made before permits of any kind are accepted.

Location/Address of Construction: Bell Buoy Park, Commercial Street, Portland						
Tax Assessor's Chart, Block & Lot	Owner.	Telephone:				
Chart# Block# Lot#	City of Portland	- \ \ \ -				
444 A 1	only of a ordana					
Lessee/Buyer's Name (If Applicable)	Contractor name, address & telephone: Casco Bay Estuary Partnership USM Muskie School, PO Box 9300 Wishcamper Center, 34 Bedford St.	Total s.f. of signage x \$2.00 Per s.f. plus \$30.00/\$65.00 For H.D. signage= Total Fee: \$				
	Portland, ME 04101-9300 (207) 780-4820	Awning Fee= cost of work Total Fee: \$ \$219				
Who should we contact when the permit is ready	Jack Vreeland/ m: <u>Montgomery Design</u> phone: 20	7-879-9152				
Tenant/allocated building space frontage (fe Lot Frontage (feet)	eet): Length: Height Single Tenant or Multi Tenant Lot	<u> </u>				
Current Specific use:						
The same what was malauses.		***************************************				
Proposed Use: Educational Panels						
Information on proposed sign(s): See attacked Freestanding (e.g., pole) sign? Yes Bldg. wall sign? (attached to bldg) Yes Proposed awning? Yes No X Is aw	No Dimensions proposed:	Height from grade:				
Bldg. wall sign? (attached to bldg) Yes  Proposed awning? Yes No X Is aw Height of awning: Length of a sthere any communication, message, tradem If yes, total s.f. of panels w/communications,	awning: Depth: ark or symbol on it? Yes No message, trademark or symbol: s.					
Information on existing and previously perm Freestanding (e.g., pole) sign? Yes Bldg. wall sign? (attached to bldg) Yes Awning? Yes No Sq. ft. area	No Dimensions: No Dimensions:	E FEB TO FEB TO Dept. of Building Inspections  Dept. of Portland Maine (				
	A site sketch and building sketch showing exactly where existing and new signage is located must be provided.  Sketches and/or pictures of proposed signage and existing building are also required.					
Please submit all of the information of	outlined in the Sign/Awning Appli	ication Checklist.				
Failure to do so may result in the auto	omatic denial of your permit.					
In order to be sure the City fully understands the full scope of the project, the Planning and Development Department may request additional information prior to the issuance of a permit. For further information visit us on-line at <a href="https://www.portlandmaine.gov">www.portlandmaine.gov</a> , stop by the Building Inspections office, room 315 City Hall or call 874-8703.						
I hereby certify that I am the Owner of record of the named property, or that the owner of record authorizes the proposed work and that I have been authorized by the owner to make this application as his/her authorized agent. I agree to conform to all applicable laws of this jurisdiction. In addition, if a permit for work described in this application is issued, I certify that the Code Official's authorized representative shall have the authority to enter all areas covered by this permit at any reasonable hour to enforce the provisions of the codes applicable to this permit.						
Signature of applicant:	vall Da	te: 2/9/11				
This is not a permit	you may not commence ANY work until th	ne nermit is issued				

ACORD. CERTIFICATE OF LIABILITY INSURANCE DATE (MM/DD/YYYY) 9/13/2010 THIS CERTIFICATE IS ISSUED AS A MATTER OF INFORMATION ONLY AND CONFERS NO RIGHTS UPON THE CERTIFICATE Willis of Northern New England HOLDER. THIS CERTIFICATE DOES NOT AMEND, EXTEND OR 260 Harlow Street ALTER THE COVERAGE AFFORDED BY THE POLICIES BELOW. P.O. Box 1080 Bangor, ME 04402-1080 INSURERS AFFORDING COVERAGE NAIC# INSURED INSURER A: General Star Indemnity Company 37362 University of Maine System INSURER B: Risk Management INSURER C: 16 Central Street INSURER D Bangor, ME 04401-5106 INSURER E: COVERAGES THE POLICIES OF INSURANCE LISTED BELOW HAVE BEEN ISSUED TO THE INSURED NAMED ABOVE FOR THE POLICY PERIOD INDICATED. NOTWITHSTANDING ANY REQUIREMENT, TERM OR CONDITION OF ANY CONTRACT OR OTHER DOCUMENT WITH RESPECT TO WHICH THIS CERTIFICATE MAY BE ISSUED OR MAY PERTAIN, THE INSURANCE AFFORDED BY THE POLICIES DESCRIBED HEREIN IS SUBJECT TO ALL THE TERMS, EXCLUSIONS AND CONDITIONS OF SUCH POLICIES. AGGREGATE LIMITS SHOWN MAY HAVE BEEN REDUCED BY PAID CLAIMS. INSRIADD'U POLICY EFFECTIVE POLICY EXPIRATION DATE (MM/DD/YY) TYPE OF INSURANCE POLICY NUMBER GENERAL LIABILITY EACH OCCURRENCE \$ DAMAGE TO RENTED PREMISES (Ea occurre COMMERCIAL GENERAL LIABILITY \$ CLAIMS MADE MED EXP (Any one person) \$ \$ PERSONAL & ADV INJURY GENERAL, AGGREGATE \$ GEN'L AGGREGATE LIMIT APPLIES PER: PRODUCTS - COMP/OP AGG POLICY AUTOMOBILE LIABILITY COMBINED SINGLE LIMIT (Ea accident) ANY AUTO ALL OWNED AUTOS BODILY INJURY (Per person) SCHEDULED AUTOS HIRED AUTOS BODILY INJURY (Per accident) NON-OWNED AUTOS PROPERTY DAMAGE (Per accident) \$ GARAGE LIABILITY AUTO ONLY - EA ACCIDENT EA ACC S ANY AUTO OTHER THAN AUTO ONLY: \$ AGG A EXCESS/UMBRELLA LIABILITY IYG402022D 08/01/10 08/01/11 EACH OCCURRENCE \$1,000,000 X OCCUR CLAIMS MADE \$1,000,000 (G/L & Auto) AGGREGATE DEDUCTIBLE RETENTION s 400000 5 WORKERS COMPENSATION AND **EMPLOYERS' LIABILITY** E.L. EACH ACCIDENT ANY PROPRIETOR/PARTNER/EXECUTIVE OFFICER/MEMBER EXCLUDED? E.L. DISEASE - EA EMPLOYEE \$ If yes, describe under SPECIAL PROVISIONS below E.L. DISEASE - POLICY LIMIT \$ 08/01/11 OTHER Umbrella 08/01/10 \$15,000,000 IUG390212G **Liability Over Excess Policy** DESCRIPTION OF OPERATIONS / LOCATIONS / VEHICLES / EXCLUSIONS ADDED BY ENDORSEMENT / SPECIAL PROVISIONS USM: Signs to be Installed at Buoy Park FFB 1 0 2011 Dept of Building Inspections City of Published Maine **CERTIFICATE HOLDER** CANCELLATION SHOULD ANY OF THE ABOVE DESCRIBED POLICIES BE CANCELLED BEFORE THE EXPIRATION City of Portland-Inspection Services DATE THEREOF, THE ISSUING INSURER WILL ENDEAVOR TO MAIL 10 DAYS WRITTEN NOTICE TO THE CERTIFICATE HOLDER NAMED TO THE LEFT, BUT FAILURE TO DO SO SHALL Attn: Marge Schmuckal IMPOSE NO OBLIGATION OR LIABILITY OF ANY KIND UPON THE INSURER, ITS AGENTS OR Zoning Administrator 389 Congress St, Room 315 REPRESENTATIVES. AUTHORIZEO REPRESENTATIVE Portland, ME 04101 Michael & Me

SQB

#### **IMPORTANT**

If the certificate holder is an ADDITIONAL INSURED, the policy(ies) must be endorsed. A statement on this certificate does not confer rights to the certificate holder in lieu of such endorsement(s).

If SUBROGATION IS WAIVED, subject to the terms and conditions of the policy, certain policies may require an endorsement. A statement on this certificate does not confer rights to the certificate holder in lieu of such endorsement(s).

#### DISCLAIMER

The Certificate of Insurance on the reverse side of this form does not constitute a contract between the issuing insurer(s), authorized representative or producer, and the certificate holder, nor does it affirmatively or negatively amend, extend or after the coverage afforded by the policies listed thereon.

#### IMPORTANT.

If the certificate holder is an ADDITIONAL INSURED, the policy(ies) must be endorsed. A statement on this certificate does not confer rights to the certificate holder in lieu of such endorsement(s).

If SUBROGATION IS WAIVED, subject to the terms and conditions of the policy, certain policies may require an endorsement. A statement on this certificate does not confer rights to the certificate holder in lieu of such endorsement(s).

#### **DISCLAIMER**

The Certificate of Insurance on the reverse side of this form does not constitute a contract between the issuing insurer(s), authorized representative or producer, and the certificate holder, nor does it affirmatively or negatively amend, extend or alter the coverage afforded by the policies listed thereon.

<u> </u>	ACC	ORD. CERTIFIC	CATE OF LIA	BIL			ICE	DATE (MW/DD/YYYY) 9/13/2010
Wil 260	Harl	Northern New England ow Street			ONLY AND O	CONFERS NO RIG IIS CERTIFICATE	AS A MATTER OF INF HTS UPON THE CERTI DOES NOT AMEND, EX ORDED BY THE POLICI	FICATE TEND OR
		( 1080 ME  04402-1080			NSURERS AF	FORDING COVE	RAGE	NAIC#
INSU	RED	University of Main - Court					nnity Company	37362
		University of Maine Syst Risk Management	em	<u> </u>	NSURER 8:			
		16 Central Street		<b>⊢</b>	INSURER C:			
		Bangor, ME 04401-5106		<b>⊢</b>	INSURER D: INSURER E:		<u> </u>	<del></del>
CO	/ERA	GES			and the last			
Al M. P(	NY REC AY PER DLICIE:	LICIES OF INSURANCE LISTED BELO QUIREMENT, TERM OR CONDITION O RTAIN, THE INSURANCE AFFORDED S. AGGREGATE LIMITS SHOWN MAY	OF ANY CONTRACT OR OTHER BY THE POLICIES DESCRIBED I	DOCUME HEREIN I	ENT WITH RESP IS SUBJECT TO	ECT TO WHICH THI	S CERTIFICATE MAY BE IS	SUED OR
NSR LTR	ADD'U	TYPE OF INSURANCE	POLICY NUMBER	POL DA	ICY EFFECTIVE TE (MM/DD(YY)	POLICY EXPIRATION DATE (MM/DD/YY)	LIMIT	8
		GENERAL LIABILITY					EACH OCCURRENCE	\$
		COMMERCIAL GENERAL LIABILITY			İ	_	DAMAGE TO RENTED PREMISES (Ea occurrence)	s
	-	CLAIMS MADE OCCUR					MED EXP (Any one person)	\$
				1			PERSONAL & ADV INJURY	\$
		DENI ACCIDATE MILE TO THE					GENERAL, AGGREGATE PRODUCTS - COMP/OP AGG	\$ 5
		POLICY PRO- JECT LOC					PRODUCTS - COMP/OP AGG	4
		AUTOMOBILE LIABILITY ANY AUTO				<del>*</del>	COMBINED SINGLE LIMIT (Ea accident)	\$
		ALL OWNED AUTOS  SCHEDULED AUTOS	·				BODILY INJURY (Perperson)	\$
		HIRED AUTOS NON-OWNED AUTOS			•		BODILY INJURY (Per accident)	s
							PROPERTY DAMAGE (Per accident)	s
		GARAGE LIABILITY					AUTO ONLY - EA ACCIDENT	S
		OTUA YNA			•		OTHER THAN EA ACC	<del></del>
A	1	EXCESS/UMBRELLA LIABILITY	IYG402022D	U6	/01/10	08/01/11	EACH OCCURRENCE	\$1,000,000
•	\	X OCCUR CLAIMS MADE	(G/L & Auto)	00	,		AGGREGATE	\$1,000,000
								\$
		DEDUCTBLE						s
٠	<u> </u>	X RETENTION \$400000					MO CTATAL LANGE	\$
		KERS COMPENSATION AND LOYERS' LIABILITY					WC STATU- OTH TORY LIMITS ER	1
	ANY	PROPRIETOR/PARTNER/EXECUTIVE	{				E.L. EACH ACCIDENT	\$
	If yes	CER/MEMBER EXCLUDED?					E.L. DISEASE - EA EMPLOYE	
A		EAL PROVISIONS below  R Umbrella	IUG390212G	OB	/01/10	08/01/11	S15.000,000	1 \$
	1	pility Over			, - vi i v		' ' '	
	Exc	ess Policy	·				RECEI	VED_
		on of operations / Locations / Vehicling to be installed at Buov		ORSEME	NT / SPECIAL PRO	VISIONS		W L
	.a. O	gne to be mataned at buoy	r as A		<u> </u>		FEB 10	2011
							Dept. of Building	
CE	RTIFIC	CATE HOLDER			CANCELLAT	ON	City of Portlar	nd Maine
		City of Portland-Inspect Attn: Marge Schmuckal Zoning Administrator			DATE THEREOF,	THE ISSUING INSURER ERTIFICATE HOLDER	ED POLICIES BE CANCELLED  WILL ENDEAVOR TO MAIL  NAMED TO THE LEFT, BUT FA	10 DAYS WRITTE
		389 Congress St, Room	315		REPRESENTATIV		OF ANY KIND UPON THE INSU	nen, 113 Auch 18 OR
		Portland, ME 04101	<b>-</b> 1-	į	AUTHORIZED RE			
					M.L	1 L me	- <i>i</i>	

Strengthening a Remarkable City, Building a Community for Life . www.portlandmaine.gov

Director of Planning and Urban Development Penny St. Louis

Job ID: <u>2011-02-402-SIGN</u> Located At: <u>56 COMMERCIAL</u> CBL<u>444 - A - 001 - 001 - - - - -</u>

#### **Conditions of Approval:**

#### Zoning

1. On 2/22/2011 Planning signed off on the special review that was required on these educational signs. Received from Barbara on2/22/11.

#### **Building**

1. Signage Installation to comply with Chapters 31 & 32 of the IBC 2009 building code.



#### Sidewalk Signs

#### Design, Location and Construction Standards

#### Quantity

One sign per establishment for each street frontage having a public entrance, provided that all dimension and location standards are met. When standards would not otherwise permit a sign, a sing may consist of multiple listings.

#### Sign Dimensions

Single Listing: Maximum width is 24 inches or such lesser width sufficient to retain 4 ½ feet of unobstructed sidewalk width perpendicular to major flows. Maximum height is 40 inches to top of sign in place. Minimum height is 30 inches to top of sign in place.

Multiple Listings: Maximum width is 30 inches or such lesser width sufficient to retain 4 1/2 feet of unobstructed sidewalk width perpendicular to major flows. Maximum height is 40 inches to top of sign in place. Minimum height is 30 inches to top of sign in place.

#### Location

Minimum distance between signs is 20 feet. Maximum distance of sign from public entrance of advertiser is 20 feet. The City may vary these distances for exceptional physical circumstances where public safety and streetscape aesthetics will be maintained. However, under no circumstances shall signs obstruct vehicular stops, benches, fire hydrants or other street visual amenities. Signs shall be located near the curb rather than the building face.

#### Materials and Graphics

All signs shall be of an A-frame type design, shall be constructed of durable, weather-resistant materials and finish, shall have no moving parts and shall be non-electrified. All signs shall be maintained in a clean and original appearance. Sign materials, graphics and finish shall be of a unified design and shall be compatible with the local streetscape. All signs shall have horizontal braces spanning each side of the sign to assure rigid support. Lettering shall be legible and consistent.

#### Sign Removal

All signs shall be removed when the business is closed or while any snow or ice exists on the walk within eight feet of the sign in any direction.

#### Insurance

No permit shall be issued unless the applicant has posted in advance with the City a Certificate of Liability listing the City as additional insured in the amount of \$400,000.00.

#### Enforcement

If the sign does not conform to the standards outlined, the permit may be revoked and once the owner has been notified, the sign could be removed.

To apply for a sign permit, stop by the Inspections Division, Portland City Hall, 389 Congress Street, room 315 with:

Certificate of liability insurance
Drawing of sign showing dimensions and design work
Payment of fees: \$30.00 plus \$2.00 per s.f. of signage
Complete application with pre-application questionnaire and checklist complet

ete RECEIVED

FEB 10 2011

FEB 10 2011

Dept of Building Inspections

Dept of Portland Name

#### **BUILDING PERMIT INSPECTION PROCEDURES**

Please call 874-8703 or 874-8693 (ONLY)

or email: buildinginspections@portlandmaine.gov

With the issuance of this permit, the owner, builder or their designee is required to provide adequate notice to the city of Portland Inspections Services for the following inspections. Appointments must be requested 48 to 72 hours in advance of the required inspection. The inspection date will need to be confirmed by this office.

- Please read the conditions of approval that is attached to this permit!! Contact this office if you have any questions.
- Permits expire in 6 months. If the project is not started or ceases for 6 months.
- If the inspection requirements are not followed as stated below additional fees may be incurred due to the issuance of a "Stop Work Order" and subsequent release to continue.
- 1. Final at completion of installation

The project cannot move to the next phase prior to the required inspection and approval to continue, REGARDLESS OF THE NOTICE OF CIRCUMSTANCES.

IF THE PERMIT REQUIRES A CERTIFICATE OF OCCUPANCY, IT MUST BE PAID FOR AND ISSUED TO THE OWNER OR DESIGNEE BEFORE THE SPACE MAY BE OCCUPIED.

ob Type:		Signs		Jo	b Descriptio	n: f	Bell Buoy Park		Job Year:		201	1
uilding Job Sta	atus Code:	Initiate Plar	n Review	Pi	n Value:	6	32		Tenant Na	ame:		
b Application	Date:			Pu	ıblic Building	; Flag: 1	1		Tenant Nu	ımber:		
stimated Value	<b>e</b> :			Sq	juare Footag	je: 7	<b>'</b> 2					
elated Parties:	•			0	F CITY				Pro	perty O	vner	
				M	lontgomery De	esign - Jac	k Vreeland		GEI	NERAL C	ONTRACT	TOR .
					Job Cl	harges				<del></del>		
Fee Code Description	Charge Amount	Permit Charge Adjustment		Charge ount	Payment Date	Receipt Number	Payment Amount		: Adjustment nount		lyment ount	Outstanding Balance
ocation ID: 44	798											
						n Details						
	rcel Number	Census Tract		GIS Z	GIS Reference							
935119 444	A 001 001		М			-70.248676	43.657204					
		-	Location Typ	e Subdiv	rision Code Su	bdivision S	ub Code Relate	d Persons	Addre	ess(es)		
		•	1						56 COMMERCIA	AL STREET	WEST	
Location Use Code	Variance Code	Use Zone Code	Fire Zo Code		nside Outside Code	Distric Code			Inspection Code		Jurisd	iction Code
		MOT U APPLICABLE	107						DISTRICT 2		CENTRAL B	JSINESS
					Structur	re Details	<del></del>		<del></del>			
Structure: I o	id 00004	5276 Alt id 93	5119				· · · · · · · · · · · · · · · · · · ·					
Occupancy Typ												<del></del>
occupancy Typ							Address					
Structure Ty	rpe Code	Structure Status	Type Squar	e Footage	Estimated Val	iue	AUG 635					
	<u> </u>		Type Squar	<b>e Footage</b> 0	Estimated Val		MMERCIAL STREE	T WEST				
Structure Ty Structures Other T	han Buildings				Estimated Va				ined Property	Value		

**Permit Data** 

Not in Alstore But Special Signing

		-

#### Job Summary Report Job ID: 2011-02-402-SIGN

Report generated on Feb 10, 2011 2:30:34 PM

Page 2

Location Id	Structure Description	Permit Status	Permit Description Issu	e Date Reiss	ue Date Expirati	on Date		
44798	Bell Buoy Park	Initialized	Signage for Bell Buoy Park					
			Insp	ection Deta	ils			
Inspection Id	Inspection Type I	inspection Result 9	Status Inspection Status Da	te Scheduled	Start Timestamp	Result Statu	s Date Final Inspection Flag	_
		<del></del>		ees Details	<del></del>			
Fee Code Descriptio		Permit Charge Adjustment	Permit Charge Adj Remark	Payment Date	Receipt Number	Payment Amount	Payment Adjustment Amount	Payment Adj Comment
nesci ibaa								
Signs	\$174.00							

#### REVOCABLE LICENSE

# RE: University of Maine System acting through the University of Southern Maine, CASCO BAY ESTUARY PARTNERSHIP SIGNS AT BUOY PARK

This revocable license is granted by the City of Portland "CITY" to the University of Maine System, acting through the University of Southern Maine, Casco Bay Estuary Partnership "CBEP" for the installation of signs on/above property owned by the CITY in the area of 54 Commercial Street, Portland, Maine, commonly known as Buoy Park, as more particularly shown on Exhibit A, attached hereto.

The installation and maintenance of the signs shall be governed by the terms of this License Agreement.

- 1. The signs shall be installed on existing piers and on logs lashed to light poles, as shown on Exhibit B attached hereto.
- 2. CBEP is hereby permitted to occupy the space located within the CITY's Buoy Park property for the placement of the signs.
- 3. CBEP shall be responsible for the proper installation and proper maintenance of the signs. In the event of damage to the same, CBEP shall promptly repair/restore/remove the signs.
- 4. CBEP shall procure and maintain liability insurance in an amount of not less than Four Hundred Thousand Dollars (\$400,000) combined single limit (or the amount stated in the Maine Tort Claims Act as the same may be amended from time to time), covering claims for bodily injury, death and property damage and shall either name the CITY as an additional insured with respect to such coverage or shall obtain a contractual liability endorsement covering the obligations of CBEP under the terms of this License Agreement.
- 5. CBEP, by execution of this License Agreement, hereby agrees to assume responsibility for any and all claims and/or damage to persons or property arising out of or in any way related to its entry upon CITY property located at 54 Commercial Street, and does hereby forever waive, release, relinquish, remise and discharge the CITY, its agents, employees, successors and assigns from any and all losses, costs or expenses (including reasonable attorneys' fees), damages, demands, liabilities, claims, actions, causes of action, suits, or judgments (collectively, "Claims") whatsoever of every name and nature, in law and in equity, including without limitation those related in any manner to any accident or injury to, or death of, any person, or any damage to property occurring on, in or in the vicinity of the area covered by this License Agreement, arising out of the presence in and use by the CBEP of the area covered by this License Agreement.

- This License Agreement is non-transferable and shall not be assigned, pledged, sublet or otherwise transferred to another party except upon the prior written approval of the CITY.
- This instrument is a license only and no provision hereof shall be construed as 7. conveying an easement or other estate in land.

the CBEP.	d upon one (1)	month written notice from the CITY to
		CITY OF PORTLAND
Date		Joseph E. Gray, Jr., City Manager
	Print Name:	UNIVERSITY OF MAINE SYSTEM  Larry Waxler, Director Office of Sponsored Programs University of Southern Maine
STATE OF MAINE CUMBERLAND, ss.		
	Dated	
	are true to the	ph E. Gray, Jr. and gave oath that the best of his knowledge, information and f, he believes the same to be true.
	Befor	e me,
		Notary Public/Attorney-at-Law

- This License Agreement is non-transferable and shall not be assigned, pledged, sublet or otherwise transferred to another party except upon the prior written approval of the CITY.
- This instrument is a license only and no provision hereof shall be construed as 7. conveying an easement or other estate in land.
- 8. This License may be revoked upon one (1) month written notice from the CITY to

the CBEP.	z epon ozac (1)	
		CITY OF PORTLAND
Date		
		Joseph E. Gray, Jr., City Manager
		UNIVERSITY OF MAINE SYSTEM
	Print Name:	Larry Waxler, Director Office of Sponsored Programs University of Southern Maine
STATE OF MAINE CUMBERLAND, ss.		
	Dated	:
	are true to the	ph E. Gray, Jr. and gave oath that the best of his knowledge, information and f, he believes the same to be true.
	Before	e me,
		Notary Public/Attorney-at-Law

#### REVOCABLE LICENSE

# RE: University of Maine System acting through the University of Southern Maine, CASCO BAY ESTUARY PARTNERSHIP SIGNS AT BUOY PARK

This revocable license is granted by the City of Portland "CITY" to the University of Maine System, acting through the University of Southern Maine, Casco Bay Estuary Partnership "CBEP" for the installation of signs on/above property owned by the CITY in the area of 54 Commercial Street, Portland, Maine, commonly known as Buoy Park, as more particularly shown on Exhibit A, attached hereto.

The installation and maintenance of the signs shall be governed by the terms of this License Agreement.

- 1. The signs shall be installed on existing piers and on logs lashed to light poles, as shown on Exhibit B attached hereto.
- 2. CBEP is hereby permitted to occupy the space located within the CITY's Buoy Park property for the placement of the signs.
- 3. CBEP shall be responsible for the proper installation and proper maintenance of the signs. In the event of damage to the same, CBEP shall promptly repair/restore/remove the signs.
- 4. CBEP shall procure and maintain liability insurance in an amount of not less than Four Hundred Thousand Dollars (\$400,000) combined single limit (or the amount stated in the Maine Tort Claims Act as the same may be amended from time to time), covering claims for bodily injury, death and property damage and shall either name the CITY as an additional insured with respect to such coverage or shall obtain a contractual liability endorsement covering the obligations of CBEP under the terms of this License Agreement.
- 5. CBEP, by execution of this License Agreement, hereby agrees to assume responsibility for any and all claims and/or damage to persons or property arising out of or in any way related to its entry upon CITY property located at 54 Commercial Street, and does hereby forever waive, release, relinquish, remise and discharge the CITY, its agents, employees, successors and assigns from any and all losses, costs or expenses (including reasonable attorneys' fees), damages, demands, liabilities, claims, actions, causes of action, suits, or judgments (collectively, "Claims") whatsoever of every name and nature, in law and in equity, including without limitation those related in any manner to any accident or injury to, or death of, any person, or any damage to property occurring on, in or in the vicinity of the area covered by this License Agreement, arising out of the presence in and use by the CBEP of the area covered by this License Agreement.

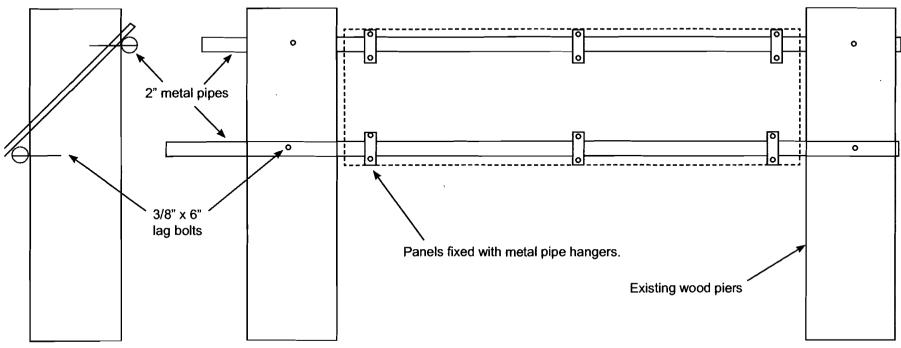


#### A. Signs on Existing Piers, Facing Water

4 Panels: 58" x 24" x 3/4" MDO with 3/4" aluminum edge trim

Supported on metal poles attached to front and back of existing 12" round piers.





# When your dog goes on the lawn, it doesn't just go on the lawn.

Rain washes dog poop and its bacteria downstream. From there, it goes on to pollute Casco Bay, its beaches and clam flats.

Seed in the state of participation of the seed of the

er hande dage wat dan also dat ab er skolikke erd have bothe at hande. A hande fast fan einstein G. Dege water Fift en neu alsom aan betal en alsom en dat en en skoliken.

So what to do? Simple. Scoop the poop. Bag it. Trash it.



it all ends up here.

it all ends up here.

When you treat the lawn you're not just treating the lawn.

You treat the lawn. Then it rains or you turn on your sprinkler. Runoff carries fertilizers and pesticides into the Bay. Bad news for fish, clams and lobsters.

The subtlett you have marken apply as the present on though with a class that the performance of the full plants for a constraint of the state of the full plants for a constraint of the state of the full plants for a constraint of the state of the performance of the state of the performance of the state of the performance of the perf

the part of medical and well flavorables, but moduling over looping to be got and in medical printing with part in the braiding finding but is become experience. But the medical discharge modern thank to be a product in the other pro-

Treat with care. Right dose at the right time.

o




When your car is leaking oil on the street, it's not just leaking oil on the street.


That leaking oil travels from car, to street, to storm drain, and on into Casco Bay.

fast acres in the banker of can draine abound the 42 banks in Coron bus, a waterbag in them begind to the sear in ord the mound of coron draining these badds mandation. Charles, leakly packets and in the is that leads are no our waters, should safely all the day in an invited and claim title. Fur you can help.

Don't leave a sheen. Maintain your car.







## A healthy Casco Bay is no accident.

To protect and restore our Bay takes research, monitoring and a plan of action. Though there are major challenges to the Bay's natural resources today, fortunately the Bay has a tremendous human resource: professionals and volunteers collaborating to protect its health.

Casco Bay Estuary Partnership coordinates the efforts of a vast number of people and organizations including the following:

- · Local, state and federal government agencies
- . Dozens of community groups and environmental organizations
- Universities and schools
- Over 40 towns and cities
- Local businesses
- · plus countless interested citizens

#### Look into the science at www.CascoBayEstuary.org

Read the Master Plan for Casco Bay. Discover the latest research in "The State of the Bay" report. See what's improving, what's not. What projects are underway, what organizations are involved, what's critical right now

**Get involved.** To protect and restore Casco Bay is a very big job Won't you help? Support one of the organizations doing this vital work Volunteer Join

Get active in your community.
Find out more at www.CascoBayEstuary.org

At Corts to re-crite tuils another form Real power lies in collaboration, become a solid, steme-based plan and then working together. We surve precons time, funds and get results. It matters, Kuping Casto Boy brailiby benefit cand and every one of us. 77 Corts were to come Casco Bay Estuary

catalyst for action: collaborating to keep Casco Bay and its watershed clean and healthy

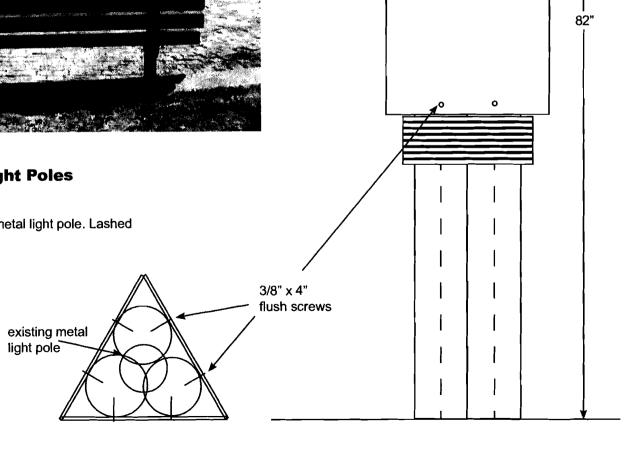





## **B** • Signs on Logs Lashed to Light Poles Panels: 3 sided. 21" x 43.5"


3, 7.5" wood poles cut out to surround existing metal light pole. Lashed top and bottom with rope

Wood poles 8', 7'10" and 7'8" tall




Dept. of Bull-ding Instructions
FEB 10 2011













,?





RECEIVED

FEB 10 2011

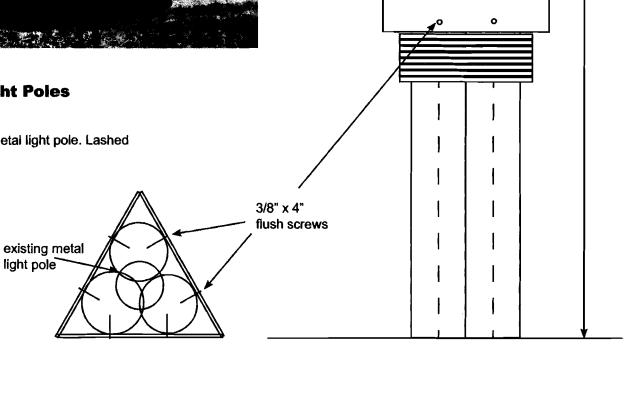
Dept. of Building Inspections
City of Portrand Mairie



## B. Signs on Logs Lashed to Light Poles Panels: 3 sided. 21" x 43.5"


3, 7.5" wood poles cut out to surround existing metal light pole. Lashed top and bottom with rope  $\,$ 


Wood poles 8', 7'10" and 7'8" tall



82"







#### A. Signs on Existing Piers, Facing Water

4 Panels: 58" x 24" x 3/4" MDO with 3/4" aluminum edge trim

Supported on metal poles attached to front and back of existing 12" round piers.



