DISPLAY THIS CARD ON PRINCIPAL FRONTAGE OF WORK



CITY OF PORTLAND BUILDING PERM

This is to certify that OFPORTLAND CITY

Job ID: 2011-02-461-ONR

Located At ALICE

CBL: 390 - - A - 006 - 001 - - - City of Portland

has permission to Construction of elevated boardwalk

provided that the person or persons, firm or corporation accepting this permit shall comply with all of the provisions of the Statues of Maine and of the Ordinances of the City of Portland regulating the construction, maintenance and use of the buildings and structures, and of the application on file in the department.

Notification of inspection and written permission procured before this building or part thereof is lathed or otherwise closed-in. 48 HOUR NOTICE IS REQUIRED. A final inspection must be completed by owner before this building or part thereof is occupied. If a certificate of occupancy is required, it must be

Fire Prevention Officer

Code Enforcement Officer / Plan Reviewer

THIS CARD MUST BE POSTED ON THE STREET SIDE OF THE PROPERTY. PENALTY FOR REMOVING THIS CAR

City of Portland, Maine - Building or Use Permit Application

389 Congress Street, 04101 Tel: (207) 874-8703, FAX: (207) 8716

| Job No: 2011-02-461-ONR | Date Applied: 2/22/2011 | | CBL: 390A-006-001(lead PERMIT ISSUED CBL) WONK is on 392-A-1 | | | | |
|--|--|---|---|--|--------------------------------------|---|--|
| Location of Construction: PRESUMPSCOT RIVER PRESERVES | Owner Name: TRAILS PORTLAND ATTN: JAIME PARKER | | Owner Address: MAR 1 8 305 Commercial Street PORTLAND, ME - MAINE 04101 City of Port | | | Phone: 329-6180 | |
| Business Name: | Contractor Name: PARKER, JAMES C | | Contractor Addre 305 Commercial Str | | Phone: 329-6180 | | |
| Lessee/Buyer's Name: | Phone: | | Permit Type: BLDG - Building | | Zone: ROS | | |
| Past Use: Public walking trail along the Presumpscot River | Proposed Use: SAME: Public walking trail along the Presumpscot River To replace 120' long x 4' wide elevated boardwalk | | Cost of Work: 3000.00 Fire Dept: Approved Depted NAT | | | CEO District: Inspection: Use Group: Type: 573 Signature: | |
| Proposed Project Description Presumpscot River Preserve. / Por | | of boardwalk | Pedestrian Activi | ties District (P.A.D.) | | > | |
| Permit Taken By: | | | | Zoning Approva | al | | |
| This permit application does not preclude the Applicant(s) from meeting applicable State and Federal Rules. Building Permits do not include plumbing, septic or electrial work. Building permits are void if work is not started within six (6) months of the date of issuance. False informatin may invalidate a building permit and stop all work. | | Special Zo Shorelan Wetlands Flood Zo Subdivis Site Plan Date: Offer Date: Offer | ion | Zoning Appeal Variance Miscellaneous Conditional Use Interpretation Approved Denied Date: | Does not F Requires F Approved | t or Landmark Require Review | |
| | | CERTIF | ICATION | | | / | |

I hereby certify that I am the owner of record of the named property, or that the proposed work is authorized by the owner of record and that I have been authorized by the owner to make this application as his authorized agent and I agree to conform to all applicable laws of this jurisdiction. In addition, if a permit for work described in the application is issued, I certify that the code official's authorized representative shall have the authority to enter all areas covered by such permit at any reasonable hour to enforce the provision of the code(s) applicable to such permit.

SIGNATURE OF APPLICANT

ADDRESS

| | V alzali PPF enter | ed a |
|-----------|---|---|
| (SU | General Bu | ilding Permit Application |
| | | B FF |
| T. OF FOR | | real estate or personal property taxes or user charges on any Revention ngements must be made before permits of any kind are accepted. |
| | Location/Address of Construction: Presumps | cot liver Freserve - 223 ALAO ALAO |
| | Total Square Footage of Proposed Structure/A | rea 480 Square Footage of Lot |
| | Tax Assessor's Chart, Block & Lot | Applicant * <u>must</u> be owner, Lessee or Buyer* Telephone: |
| | Chart# Block# Lot# | Name Portland Trails |
| 1 | 392-A 16 001 | Address 305 Commercial St. 13 detil |
| | 312 400 | City, State & Zip Portland, ME 04101 |
| | Lessee/DBA (If Applicable) | Owner (if different from Applicant) Cost Of |
| | Troy Moon | Name City of Portland Work: \$ 3000 |
| | FEB 2 2 2011 | Address 389 Congress St. C of O Fee: \$ |
| Dept | of Building Inspections 874-8801 | Owner (if different from Applicant) Cost Of Name City of Portland Work: \$_3000 Address 389 Congress St. C of O Fee: \$ City, State & Zip Portland, ME Total Fee: \$O() |
| C | Current legal use (i.e. single family) P.61. | c Walking Trail |
| | | |
| | Proposed Specific use:P_blic_ Is property part of a subdivision?NO | If yes, please name |
| | Project description: Replacement / Cons | truction of 120'long x 4' wide elevated boardwalk. |
| _ | Boardwalk will be a maximum | of 24" From grade; no railing is planned. |
| | | |
| | Contractor's name: Portland Trail | |
| | Address: 305 Commercial | |
| | City, State & Zip Portland, M | |
| | Who should we contact when the permit is read | y: Jaime Parker Telephone: 329-6180 |
| | Mailing address: (above) | |

Please submit all of the information outlined on the applicable Checklist. Failure to do so will result in the automatic denial of your permit.

In order to be sure the City fully understands the full scope of the project, the Planning and Development Department may request additional information prior to the issuance of a permit. For further information or to download copies of this form and other applications visit the Inspections Division on-line at www.portlandmaine.gov, or stop by the Inspections Division office, room 315 City Hall or call 874-8703.

I hereby certify that I am the Owner of record of the named property, or that the owner of record authorizes the proposed work and that I have been authorized by the owner to make this application as his/her authorized agent. I agree to conform to all applicable laws of this jurisdiction. In addition, if a permit for work described in this application is issued, I certify that the Code Official's authorized representative shall have the authority to enter all areas covered by this permit at any reasonable hour to enforce the provisions of the codes applicable to this permit.

Signature: This is not a permit; you may not commence ANY work until the permit is issue





Strengthening a Remarkable City, Building a Community for Life . www.portlandmaine.gov

Director of Planning and Urban Development Penny St. Louis

Job ID: 2011-02-461-ONR

Located At: ALICE

CBL: <u>390 - - A - 006 - 001 - - - - -</u>

Conditions of Approval:

Zoning

- 1. This permit is being approved on the basis of plans submitted. Any deviations shall require a separate approval before starting that work.
- 2. This replacement boardwalk is within the Shoreland Zone area. Caution shall be taken to meet all Best Management Practices as outlined by the State during this reconstruction.

PERMIT ISSUED

BUILDING PERMIT INSPECTION PROCEDURES Please call 874-8703 or 874-8693 (ONLY) or email: buildinginspections@portlandmaine.gov City of Portland

With the issuance of this permit, the owner, builder or their designee is required to provide adequate notice to the city of Portland Inspections Services for the following inspections. Appointments must be requested 48 to 72 hours in advance of the required inspection. The inspection date will need to be confirmed by this office.

- Please read the conditions of approval that is attached to this permit!! Contact this office if you have any questions.
- Permits expire in 6 months. If the project is not started or ceases for 6 months.
- If the inspection requirements are not followed as stated below additional fees may be incurred due to the issuance of a "Stop Work Order" and subsequent release to continue.
- 1. Final inspection required upon completion of work.

The project cannot move to the next phase prior to the required inspection and approval to continue, REGARDLESS OF THE NOTICE OF CIRCUMSTANCES.

IF THE PERMIT REQUIRES A CERTIFICATE OF OCCUPANCY, IT MUST BE PAID FOR AND ISSUED TO THE OWNER OR DESIGNEE BEFORE THE SPACE MAY BE OCCU0PIED.

Job Summary Report Job ID: 2011-02-461-ONR

| | | 011 2:35:04 PM | | | | | | | Pag |
|---|---|--|-----------------------------|---------------------------|-------------------|-------------------|-----------------------------|--------------------------|------------------------|
| ob Type: | | Other Non-Resid | ential Job Des | cription: | Presump Trails | scot River Pre | eserves / Portland | Job Year: | 2011 |
| uilding Job St | atus Code: | Initiate Plan Rev | iew Pin Valu | ıe: | 705 | | | Tenant Name: | |
| ob Application | Date: | | Public B | Building Flag | : N | | | Tenant Numbe | r: |
| stimated Valu | e: | 3,000 | Square | Footage: | | | | | |
| elated Parties | 5: | | OF CITY | (| | | Proper | ty Owner | |
| | | | JAMES (| C. PARKER - J. | AMES PARKI | ER | PLUMB | ING CONTRACTO | २ |
| | | | - Jaime | Parker | | | GENER | AL CONTRACTOR | |
| | | | | Job C | harges | | | | |
| Fee Code Description | Charge Amount | Permit Charge Adjustment | Net Charge Amount | Payment Date | Receipt Number | Payment Amount | Payment Adjustmer Amount | nt Net Payment Amount | Outstanding Balance |
| b Valuation Fees | \$50.00 | | \$50.00 | 2/24/11 | 1510 | \$50.00 | | \$50.00 | \$0.0 |
| 39 | | ska u | | | -70.283875 | 43./24535 | | | |
| 30 | 92-A-1 92-A-1 93-9-A 449-A | -243-1 | 1 | | | | Code Related Persons | ALICE STREET WES | |
| June 20 | 92-A-1 93-9-A 499-A | $\frac{1}{24}$ | 1 | | | | | ALICE STREET WES | |
| 30 | 92-A-1 93-9-A 499-A | -243-1 | 1 | | | | | ALICE STREET WES | |
| June 20 | 92-A-1 93-9-A 499-A | -243-1 | 1 | Inside Outside | | | | ALICE STREET WES | |
| 30 Location Use Co GOVERNMENTAL | 92-A-1 43-49-A 499-A de Variance | -243-1 | 1 Fire Zone Code | Inside Outside | Code Distric | | | ALICE STREET WES | |
| 30 Location Use Co GOVERNMENTAL | 92-A-1 449-A de Variance | $\frac{1}{27a^{3}}$ | 1 Fire Zone Code | Inside Outside | Code Distric | | | ALICE STREET WES | |
| Location Use Co GOVERNMENTAL Structure: Co | 92-A-1 43-49-A de Variance | $\frac{1}{27a^{3}}$ | 1 Fire Zone Code walk | Inside Outside Structu | Code Distric | | | ALICE STREET WES | |
| 34 Location Use Co GOVERNMENTAL Structure: Co Occupancy Typ | 92-A-1 93-4-4 de Variance | 1 -2 Code Use Zone Code ROS od elevated board Structure Status Type | 1 Fire Zone Code walk | Inside Outside Structu | Code Distric | ct Code Gene | | ALICE STREET WES | |

Permit #: 20111578

Permit Data

mThe

Job Summary Report Job ID: 2011-02-461-ONR

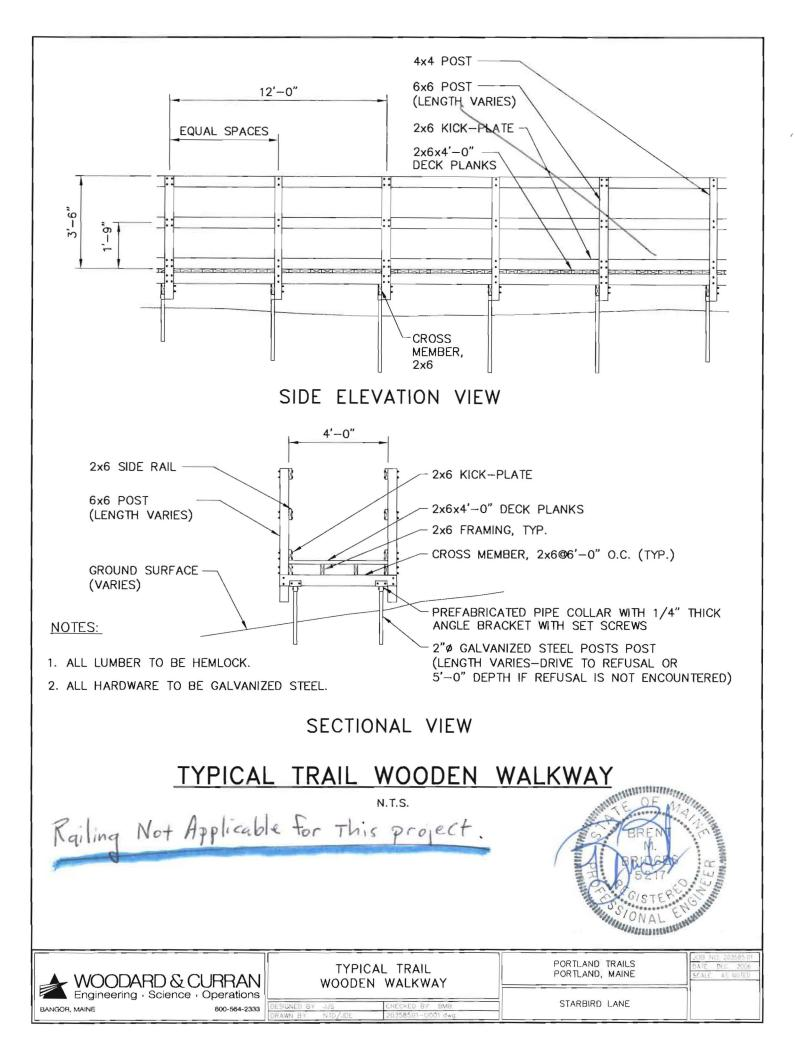
Report generated on Feb 28, 2011 2:35:04 PM

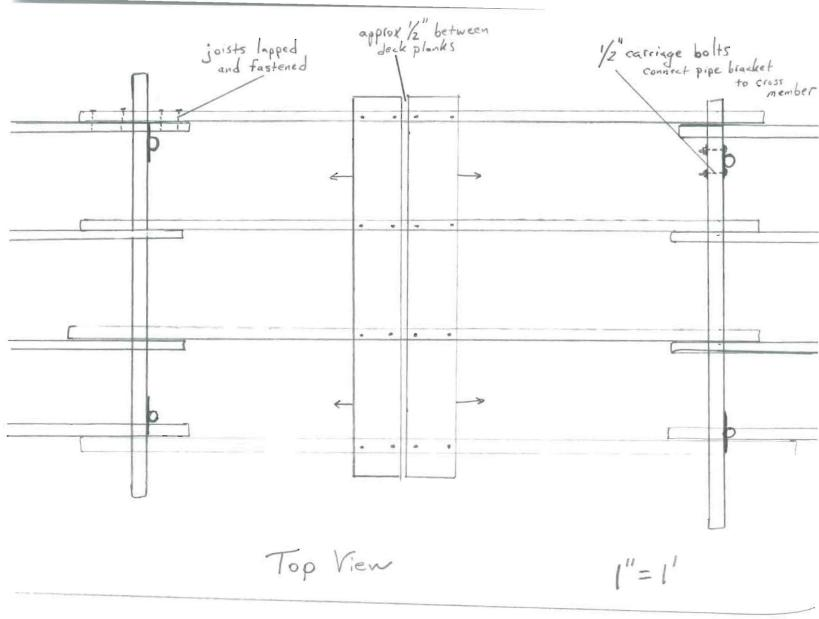
Page 2

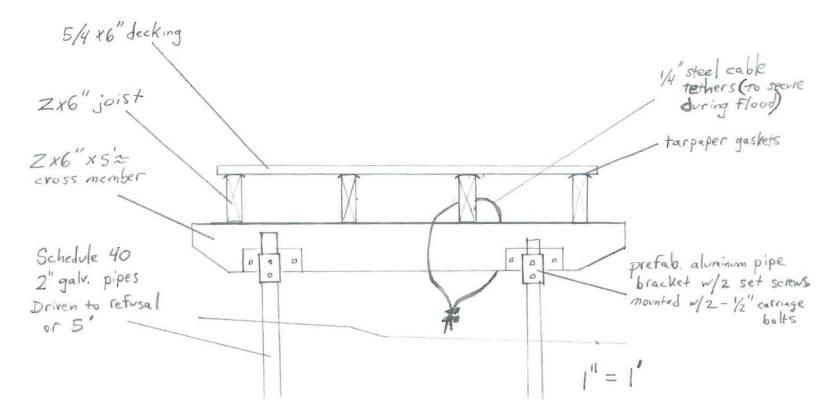
| Location Id | Structure Descripti | on Permit Sta | tus Permit Descrip | ption Is | sue Date R | eissue Date | Expiration | Date | |
|---------------|----------------------------|----------------------|--------------------------|--------------|--------------|-------------|------------|-----------------------|------------|
| 47364 | Construction od elevated b | oardwalk Initialized | Construction of elevated | d boardwalk | | | | | |
| | | | Inspe | ction Detail | S | | | | |
| Inspection Ic | Inspection Type Ins | pection Result Statu | s Inspection Status Date | Scheduled S | tart Timesta | mp Result S | tatus Date | Final Inspection Flag | |
| | | | Fe | es Details | | | | | |
| Fee Code | e Charge | Permit Charge | Permit Charge Adj | Payment | Receipt | Payment | t Payr | nent Adjustment | Payment Ad |
| Descriptio | n Amount | Adjustment | Remark | Date | Number | Amount | | Amount | Comment |

Panel Z - Zonex









Gayle Guertin - Re: CBL: 392 A001

| From: | Victoria Bourret |
|----------|----------------------------------|
| То: | Benjamin Ouellette; Sue Jennings |
| Date: | 2/28/2011 11:40 AM |
| Subject: | Re: CBL: 392 A001 |
| CC: | Gayle Guertin; Marge Schmuckal |
| | |

Gayle - I switched the parcels. You can go add the structure and plan review now.

Thanks

Vicki Bourret, Application Program Manager City of Portland, Maine (207) 874-8739 Fax: 756-8239 vjm@portlandmaine.gov

>>> Benjamin Ouellette 2/28/2011 11:25 AM >>> Here's what we have in GIS. The CBL 392 A001 does exist. It has a Lead CBL value of 390 A006. See attached PDF for details.

Ben Ouellette, GISP GIS Manager City of Portland, Maine (207) 874-8746

>>> Victoria Bourret 2/28/2011 11:19 AM >>> Inspections wants to use this CBL for a property but I can not find a record of it. Does it exist still?

Thanks

Vicki Bourret, Application Program Manager City of Portland, Maine (207) 874-8739 Fax: 756-8239 vjm@portlandmaine.gov

Gayle Guertin - Re: CBL: 392 A001

| From: | Victoria Bourret |
|----------|----------------------------------|
| To: | Benjamin Ouellette; Sue Jennings |
| Date: | 2/28/2011 11:40 AM |
| Subject: | Re: CBL: 392 A001 |
| CC: | Gayle Guertin; Marge Schmuckal |

Thanks Ben.

Vicki Bourret, Application Program Manager City of Portland, Maine (207) 874-8739 Fax: 756-8239 vjm@portlandmaine.gov

>>> Benjamin Ouellette 2/28/2011 11:25 AM >>> Here's what we have in GIS. The CBL 392 A001 does exist. It has a Lead CBL value of 390 A006. See attached PDF for details.

Ben Ouellette, GISP GIS Manager City of Portland, Maine (207) 874-8746

>>> Victoria Bourret 2/28/2011 11:19 AM >>> Inspections wants to use this CBL for a property but I can not find a record of it. Does it exist still?

Thanks

Vicki Bourret, Application Program Manager City of Portland, Maine (207) 874-8739 Fax: 756-8239 vjm@portlandmaine.gov