Form # P 04

## DISPLAY THIS CARD ON PRINCIPAL FRONTAGE OF WORK

# CITY OF PORTLAND

Please Read Application And Notes, If Any, Attached

**ECTION** PERMI

Permit Number: 071243

342 B001001 OCT 2 5 2007

This is to certify that WHITE PAUL G /Bangor N

has permission to Replace existing signage

AT \_50 ALLEN AVE

this department.

epting this permit shall comply with all m or ation ances of the City of Portland regulating ine and of the of buildings and sa tures, and of the application on file in

Apply to Public Works for street line and grade if nature of work requires such information.

provided that the person or persons,

of the provisions of the Statutes of

the construction, maintenance and u

fication insped n must n and w n permi n procu re this ding or t thered ed or losed-in, IR NOTICE IS REQUIRED.

A certificate of occupancy must be procured by owner before this building or part thereof is occupied.

OTHER REQUIRED APPROVALS

Fire Dept.

Health Dept.

**Appeal Board** 

Other \_

Department Name

Jumis M. Maully 10/25/07
Director - Building & Inspection Services

PENALTY FOR REMOVING THIS CARD

City of Portland	l, Maine - E	Building or Use	Permi	t Application	ı [	Permit No:	Issue Date:		CBL:	
389 Congress Stre	•	•			- 1	07-1243			342 B00	01001
Location of Construction	on:	Owner Name:			O	wner Address:			Phone:	
50 ALLEN AVE		WHITE PAUL	L G		8	3 SUMMIT ST				_
Business Name:		Contractor Name			Co	ontractor Address:			Phone	
		Bangor Neon,	Inc.		1	567 Hammond S	treet Bango	or	20794727	66
Lessee/Buyer's Name		Phone:				ermit Type:				Zone:
				]		Signs - Permanen	<u>t</u>			B- 2
Past Use:		Proposed Use:			P	ermit Fee:	Cost of Wor		CEO District:	
Commercial -Retail		Commercial -I	Retail/ Office -		\$182.00 \$182.0			5		
Paul G. 1	whit	Replacevexistin	ng <del>sign</del> a	ige building	FIRE DEPT: Approved INSP		INSPEC	PECTION:		
		Comm. I	sisting eignage building on tree shoot of ?		Denied U			Jse Group: 15 Type: Sign		
		T CYTIONE Y	W 01	110114 5.23				ーエ	BC 20	υ3
Proposed Project Descr	intion.									
Replace existing sig	ibrion:	an Lilding in	plan	مر اسر	6:		Signatur	nature: Im 10/25/07		
Replace existing sign			7	012 (102	Signature: Signatu  PEDESTRIAN ACTIVITIES DISTRICT (F		RICT (P.	(PAD)		
5 thinking sign	an roman	e of buildingsing	Action: Approx						5	
		,			ed Approved w/Conditions Denied			Denied		
				Signature:			Date:			
Permit Taken By:	1	te Applied For:				Zoning	Approva	 .l	<del>-</del>	
ldobson	1	0/0 /2007								
1. This permit app	olication does	not preclude the	Spe	cial Zone or Review	vs Zoning Appeal		ŀ	Historic Preservation		
Applicant(s) from meeting applicable State and Federal Rules.		☐ Si	noreland		☐ Variance			Not in District or Landmark		
<ol> <li>Building permits do not include plumbing, septic or electrical work.</li> </ol>		│ □ w	etland	eland Miscellaneou		neous	Does Not Require Review		uire Review	
•		work is not started		ood Zone	Conditional Use			Requires Review		
		vork is not started late of issuance.	Flood Zone		Conditional Osc			Requires Review		
False informati			Subdivision		Interpretation			Approved		
permit and stop	all work									
-			│	te Plan		Approve	d		Approved w/0	Conditions
	PERMIT	CSHED 22								
OCT 5		Maj ☐ Minor ☐ MM ☐ ☐ Denie		Denied	Denied		Denied			
				_ [			ABU			
		Date:	10/24/07 A	14)07 / Date:			Date:			
	The state of the second				-					
C	1.1.	ARTIAND								
	reserve to the same									
			_	PEDTIELC ATIO		т				

### **CERTIFICATION**

I hereby certify that I am the owner of record of the named property, or that the proposed work is authorized by the owner of record and that I have been authorized by the owner to make this application as his authorized agent and I agree to conform to all applicable laws of this jurisdiction. In addition, if a permit for work described in the application is issued, I certify that the code official's authorized representative shall have the authority to enter all areas covered by such permit at any reasonable hour to enforce the provision of the code(s) applicable to such permit.

SIGNATURE OF APPLICANT	ADDRESS	DATE	PHONE
RESPONSIBLE PERSON IN CHARGE OF WORK, TITLE		DATE	PHONE

#### Permit No: CBL: Date Applied For: City of Portland, Maine - Building or Use Permit 07-1243 10/01/2007 342 B001001 389 Congress Street, 04101 Tel: (207) 874-8703, Fax: (207) 874-8716 Location of Construction: Owner Name: Owner Address: Phone: 50 ALLEN AVE WHITE PAUL G 83 SUMMIT ST **Business Name:** Contractor Name: Contractor Address: Phone Bangor Neon, Inc. 1567 Hammond Street Bangor (207) 947-2766 Lessee/Buyer's Name Phone: Permit Type: Signs - Permanent Proposed Use: **Proposed Project Description:** Commercial -Retail/ Office - Paul G. White - Remove two building Remove two building signs and replace two remaining building signs and replace two remaining building signs. Replace signs. Replace freestanding sign. freestanding sign. Reviewer: Ann Machado 10/24/2007 Dept: Zoning **Approval Date:** Status: Approved Note: Presently the signs are legally nonconforming since there are five building signs and the ordinance only Ok to Issue: allows two. The building is becoming more compliant because two of the signs are being removed, and two others that are being replaced are the same size as the exisitng signs. 10/25/2007 Dept: Building Reviewer: Tom Markley **Approval Date: Status:** Approved with Conditions Ok to Issue: Note:

1) Signage Installation to comply with Chapter 31 of the IBC 2003 building code.

2) Application approval based upon information provided by applicant. Any deviation from approved plans requires separate review and approval prior to work.

#### **Comments:**

10/23/2007-amachado: Left message for Lee White from Bangor Neon to call. Questions about existing signs and what is being removed.

# Signage/Awning Permit Application

If you or the property owner owes real estate or personal property taxes or user charges on any property within the City, payment arrangements must be made before permits of any kind are accepted


Location/Address of Construction: 50	ALLEN AVENUE			
Tax Assessor's Chart, Block & Lot Chart# Block# Lot#	Owner: Telephone:			
Lessee/Buyer's Name (If Applicable)	Contractor name, address & telephone: BANGOR NEON, INC. 1567 HAMMOND ST. BANGOR ME 04401	Per s.f. plu For H.D.: Fee: \$7	of signage x \$2.00 us \$30.00/\$65.00 signage= Total 78.50 Fee= cost of work ee: \$	
Who should we contact when the permit is rea	dy: <u>BANGOR NEON, INC.</u> phone:	947 276	600	
Tenant/allocated building space frontage ( Lot Frontage (feet)	feet): Length: Height Single Tenant or Multi Tenant Lot	The City	1 200	
Current Specific use: Retail  If vacant, what was prior use: Proposed Use:  Information on proposed sign(s): Sign of Freestanding (e.g., pole) sign? Yes Note of Sign of Sign wall sign? (attached to bldg) Yes X		g sign.	ht from grade:	
Proposed awning? Yes No Is a Height of awning: Length o Is there any communication, message, trader		f.	76 X2 + 30=	
Information on existing and previously per Freestanding (e.g., pole) sign? Yes X Bldg. wall sign? (attached to bldg) Yes X Awning? Yes No Sq. ft. ar	mitted sign(s):  No Dimensions: 49" by 84  No Dimensions: 48" by 73  ea of awning w/communication:	11 11		
A site sketch and building sketch showing Sketches and/or pictures of proposed sign			st be provided.	
Please submit all of the information Failure to do so may result in the au		cation Ch	necklist.	
n order to be sure the City fully understands the dditional information prior to the issuance of Building Inspections office, room 315 City Hal	ne full scope of the project, the Planning and I a permit. For further information visit us on-li			
hereby certify that I am the Owner of record of the uthorized by the owner to make this application as permit for work described in this application is issu- reas covered by this permit at any reasonable hour t	his/her authorized agent. I agree to conform to all ned, I certify that the Code Official's authorized rep	applicable lav resentative sh	ws of this jurisdiction. In addition, if	

B2-sing letwork. This is not a permit; you may not commence ANY work until the permit is issued.

1 per head facing abortly st. + are

Sexishing signs. 3 4x6 - replace 2 - care six existing philphrument

2 2.5x6 - remare 1



REPLACEMENT PAN FACE FOR EXISTING LIGHTED SIGN

EXISTING 4'X6' PG WHITE TILE SIGN FACE TO BE CHANGED TO NEW LOGO, SAME NAME 13 FT FROM GRADE TO BOTTOM OF SIGN EXISTING WOOD MODE SIGN IS 2.5'X 6' OCT 2 1 2007



EXISTING 3.16' X 6.41' NON ILLUMINATED SIGN TO BE REPLACED WITH A 4' X 7' ILLIMINATED 10 FT FROM GRADE TO BOTTOM OF EXISTING SIGN NEW SIGN TO BE 10' FROM GRADE

ILLUMINATED SIGN

SET BACK NOTE: THE LEADING EDGE OF SIGN IS AFPROX. 7' FROM EDGE OF STREET

	大日子の一日本大学という一次では大学の日本の大学の一次の一次の一次の一大学の一大学			TECHNIC SERVICE THE SERVICE THAT IS NOT THE	HOLDER STREET
CLATORIEM:	ACALID:	Distr.	Aldrysine	ie)	
PG WHITE TILE	5/4" = 1'-0"			This drawing and difficultation of antiffice states and section and states and section and	Statistics said form.
AAYES	DRAWN BY	AFFROVES	1	post without without permittion.	This delign may rep
09/24/07	LDW		<b>!</b>	laining to that in conto to inquire producted to significant this from	التراجية إساقال يفرون فالا
03724707			]	Number Spartigi er (spreplatis) e BANGCIR MICON SCHOOL SERVICE	had by refulled to the



REPLACEMENT PAN FACE FOR EXISTING LIGHTED SIGN

EXISTING 4X6 WOOD MODE SIGN SIGN FACE TO BE CHANGED TO PG WHITIE IS FT FROM GRADE TO BOTTOM OF SIGN EXISTING PG WHITE TILE SIGN TO BE REMOVED


OCT 2 1 2007

PROPOSED SIGNS FOR PAUL G. WHITE TILE RETAIL OFFICE 50 ALLEN AVE.





Secretsel 10 puloz. 22



**EXISTING SIGN** 



PROPOSED SIGN



**CERAMIC TILE + WOOD + CARPET STONE \* FLOORING** 

REPLACEMENT PAN FACE FOR EXISTING LIGHTED SIGN

EXISTING 4X6 WOOD MODE SIGN SIGN FACE TO BE CHANGED TO PG WHITE 13 FT FROM GRADE TO BOTTOM OF SIGN EXISTING PG WHITE TILE SIGN TO BE REMOVED

PROPOSED SIGNS FOR PAUL G. WHITE TILE ETAIL OFFICE 50 ALLEN AVE.

Paul G.White

**Interior Solutions** 





3/4'' = 1'-0''PG WHITE TILE DRAWN FIN LDW 09/24/07

48×73=

24.33



EXISTING SIGN



PROPOSED SIGN

49 in

EXISTING 3.16' X 6.41' NON ILLUMINATED SIGN TO BE REPLACED WITH A 4' X 7' ILLIMINATED

NEW SIGN TO BE 10' FROM GRADE

10 FT FROM GRADE TO BOTTOM OF EXISTING SIGN



73 in

**CERAMIC TILE + WOOD + CARPET STONE • FLOORING** 

REPLACEMENT PAN FACE FOR EXISTING LIGHTED SIGN

EXISTING 4'X6' PG WHITE TILE SIGN FACE TO BE CHANGED TO NEW LOGO, SAME NAME 13 FT FROM GRADE TO BOTTOM OF SIGN EXISTING WOOD MODE SIGN IS 2.5'x 6'


84 in



EXISTING SIGN

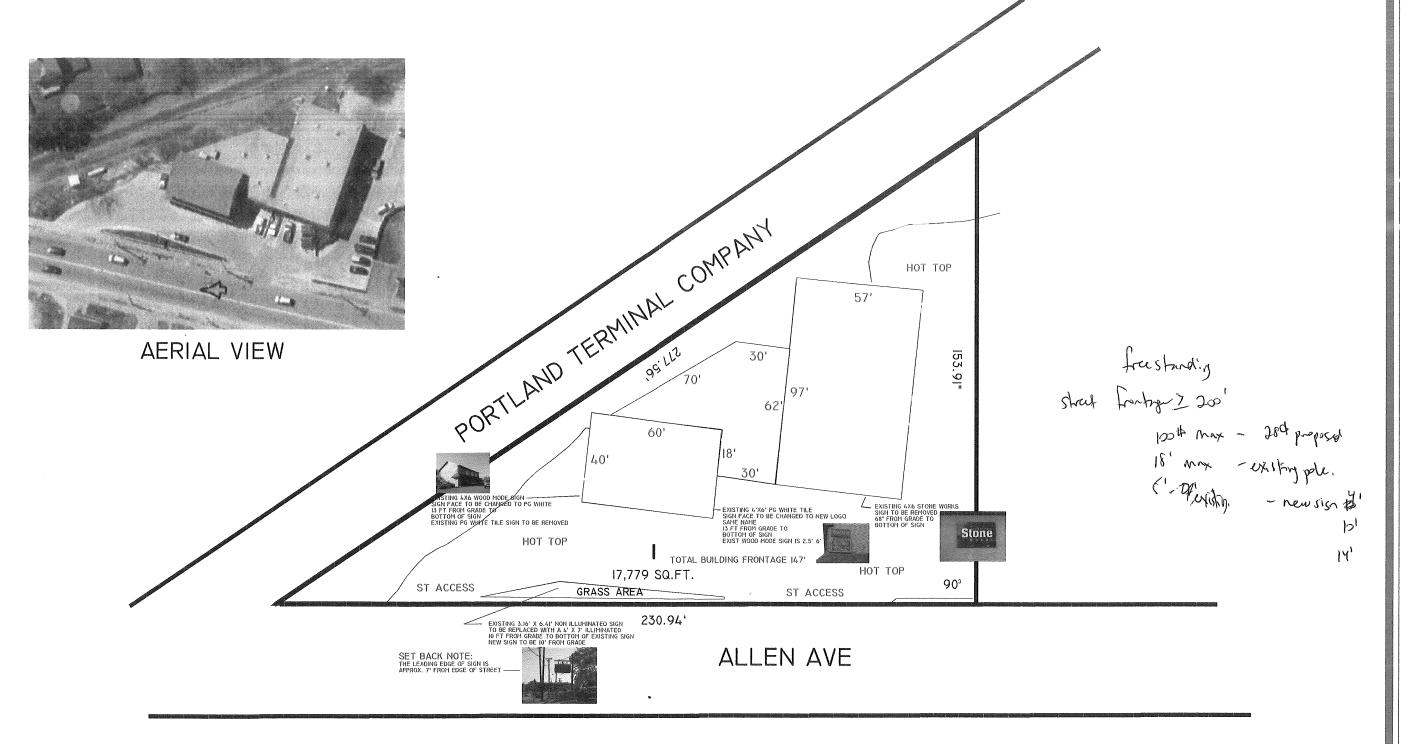


PROPOSED SIGN



ILLUMINATED SIGN

SET BACK NOTE: THE LEADING EDGE OF SIGN IS APPROX. 7' FROM EDGE OF STREET



# PAUL G. WHITE TILE CO. 50 ALLEN AVE. PLOT PLAN





4	1567 Hammond St.	F LDS/L/MZIII.	" SLA
	Bangor ME 04401	PG WHITE TILE	NO
	Tel: (207) 9 <b>47-276</b> 6	<i>▶ DATE</i> :	<i>⊳ DRA</i>
	Fax (207) 942-5931	09/24/07	L
l	1-800-639-7103	09/24/0/	

STOMER:	<i>⊳scale</i> :	<i>▶DW6.</i> #	<i>⊳NOTES:</i>
G WHITE TILE	NONE' = 1'-0''		
TE:	<i>▶DRAWN</i> BY:	► APPROVED:	
09/24/07	LDW		

This drawing and all information thereon is properly of BANGOR NEON INC. and is protected by the copyright lower of the protected by the copyright lower of the full ded Stotes. Under such lower, this design may not be reproduced in whole or in beat compared to the copyright of the copyright of the copyright of the property of the purpose of obtaining a bild or quote to have this copyrighted design produced as signage. This drawing and any copies thereof (partial or complete) shall be returned to BANGOR IRON INC. on demand.