Form # P 04

DISPLAY THIS CARD ON PRINCIPAL FRONTAGE OF WORK

CITY OF PORTLAND

Please Read Application And Notes, If Any, Attached

BU

Permit Number: 081546

This is to certify thatEMC_AFFORDABL	E HOUSIN PRESER	V/Sign Desi	
has permission toinstall New Freestan	ding 4'x6 S Meador rook	A tments.	
AT 1390 FOREST AVE		CB 294_C	C068001
provided that the person or per of the provisions of the Statute the construction, maintenance this department.	es of Ma	oces of	his permit shall comply with al the City of Portland regulating and of the application on file in
Apply to Public Works for street line and grade if nature of work requires such information.	Noti Ition of special	ssic procured partnereof is ed-in. 24	A certificate of occupancy must be procured by owner before this building or part thereof is occupied.
OTHER REQUIRED APPROVALS Fire Dept. Health Dept.			
Appeal Board Other Department Name		124	1,5/08 Clt 1 Mb
	 PENALTY FOR REMOV	ING THIS CARD	guestics assumed inspection activates

City of Portland,	Maine - Buil	lding or Use	Permi	t Applicatio	n Per	rmit No:	Issue Date	 ار:	CBL:		
389 Congress Street,	04101 Tel: ((207) 874-8703	B, Fax:	(207) 874-871	6	08-1546	12/	5/08	294 C0	68001	
Location of Construction:		Owner Name:			Owner	r Address:		/ 	Phone:	<u> </u>	
1390 FOREST AVE EMC AFFOR			DABLE	DABLE HOUSING P 752 MAIN ST			207-856-2600		2600		
Business Name: Contractor Name			•		Contractor Address:				Phone		
		Sign Design In	nc		PO Box 207 Westbrook				2078562600		
Lessee/Buyer's Name	_	Phone:			Permit Type:				Zone:		
				_	Sign	ıs - Permane	nt 			<u> </u>	
Past Use:		Proposed Use:		Permit Fee: Cost of Work			k:	CEO District:			
Multi Family		Multi Family -				\$78.00		00.00	5		
		Freestanding 4			FIRE			INSPE	CTION:		
		MeadowBrook	k Aparti	ments.			Use G	roup:	179g ~		
									100-	2007	
<u> </u>]				10 e	ر کی	
Proposed Project Descript									10/1		
install New Freestandi	ng 4'x6 Sign. M	1eadowBrook A	partme	nts.	Signat			Signati		<u> 28 CR</u>	
					PEDE	STRIAN ACT	IVITIES DIST	TRICT (P.A.D.) /		
					Action	n: Appro	ved App	proved w	/Conditions	Denied	
					G:	.			Data		
D MATERIAL D	The second		T-		Signat				Date:		
Permit Taken By:	_	pplied For: 1/2008				Zoning	Approva	al			
			Sne	cial Zone or Revie	we	Zoni	ng Anneal		Historic Pres	ervation	
1. This permit applie			-	Special Zone or Reviews Shoreland Wetland Yemeved Wetland Yemeved This is North Flood Zone 2nd 5.80 Conditional Use							
Applicant(s) from Federal Rules.	meeting applic	cable State and				Varianc	Variance		Tot in District or Landma		
			all seed -								
2. Building permits do not include plumbing,			Wetland removed Miscel		cellaneous		☐ Does Not Re	Does Not Require Review			
septic or electrica			I has is in the		sign _ continued the				Requires Review		
3. Building permits are void if work is not started within six (6) months of the date of issuance.			I Flood Zone		Conditional Use			Requires Review			
False information			☐ Subdivision		Interpretation		i	Approved			
permit and stop al		g						Приности			
			 	te Plan		Approv	ed		Approved w/	Conditions	
\$ - 100 f o		- 27	Maj Minor MM Cardy Cun		Denied			Denied O			
	diff lacing				reprint						
*			Date: 2 (2) 12/1		Date:				Date:		
				13 (0)	10	<u>;</u>					
	متعد عدد نص مجدد در مانس ای ماهای عدد این است.										
	1 1 4 4										
* cycle amount and an existing of the second	and a second decision is first to the second of										
			(CERTIFICATI	ON						
I hereby certify that I a	m the owner of	record of the na	med pr	operty, or that the	ne prop	osed work is	s authorized	by the	owner of recor	rd and that	
I have been authorized											
jurisdiction. In addition											
shall have the authority such permit.	to enter all are	as covered by si	ucn pen	nit at any reaso	nable n	our to entor	ce the provi	ision oi	the code(s) ap	piicable to	
suon pormit.											
SIGNATURE OF APPLICA	ANT			ADDRES	S		DATE		PHO	NE	
RESPONSIBLE PERSON I	N CHADGE OF II	JORK TITLE					.—— DATE		PHO		
TYPOT OTADIDEE LEVOON I	IN CLIMINOE OF W	OKK, IIILE					DATE		1110		

City of Portland, Main	ne - Building or Use Permit		Permit No:	Date Applied For:	CBL:
•	01 Tel: (207) 874-8703, Fax: (2		08-1546	12/11/2008	294 C068001
Location of Construction:	Owner Name:		Owner Address:		Phone:
1390 FOREST AVE	EMC AFFORDABLE	HOUSING P	752 MAIN ST		207-856-2600
Business Name:	Contractor Name:		Contractor Address:		Phone
	Sign Design Inc		PO Box 207 Westl	brook	(207) 856-2600
Lessee/Buyer's Name	Phone:		Permit Type:		· · · · · · · · · · · · · · · · · · ·
			Signs - Permanent	t	
Proposed Use:		Propose	d Project Description:	<u></u>	
Multi Family - install New l Apartments.	Freestanding 4'x6 Sign. MeadowBr	ook install	New Freestanding	4'x6 Sign. MeadowE	3rook Apartments.
Dept: Zoning S	Status: Approved with Conditions	Reviewer:	Marge Schmucka	Approval D	ate: 12/11/2008 Ok to Issue:
	e removed. This property is appro-	ved for only one	sign, as proposed	on the current applic	cation.
1 /	al for an additional dwelling unit. You has stoves, microwaves, refrigerate		•		nt including, but
This property shall remain application for review a	ain 5 buildings with a total of 44 dynd approval.	welling units. A	ny change of use sh	all require a separate	e permit
Dept: Building	Status: Approved with Conditions	Reviewer:	Chris Hanson	Approval D	ate: 12/15/2008
Note:					Ok to Issue: 🗹
1) Signage Installation to o	comply with Chapter 31 of the IBC	2003 building	code.		

BUILDING PERMIT INSPECTION PROCEDURES

Please call 874-8703 or 874-8693 (ONLY)

to schedule your inspections as agreed upon Permits expire in 6 months, if the project is not started or ceases for 6 months.

The Owner or their designee is required to notify the inspections office for the following inspections and provide adequate notice. Notice must be called in 48-72 hours in advance in order to schedule an inspection:

By initializing at each inspection time, you are agreeing that you understand the inspection procedure and additional fees from a "Stop Work Order" and "Stop Work Order Release" will be incurred if the procedure is not followed as stated below.

A Pre-construction Meeting will take place upon receipt of your building permit.							
X Final inspection required at co	ompletion of work.						
1 1	or certain projects. Your inspector can advise you pancy. All projects <u>DO require</u> a final inspection						
If any of the inspections do not occur, th REGARDLESS OF THE NOTICE OR	ne project cannot go on to the next phase, CIRCUMSTANCES.						
CERIFICATE OF OCCUPANICES MUTHE SPACE MAY BE OCCUPIED.	UST BE ISSUED AND PAID FOR, BEFORE						
Signature of Applicant/Designee	Date						
Signature of Inspections Official	Date						

Noil

CBL: 294 C068001 **Building Permit #:** 08-1546


Table 2.1

- # freestanding signs per lot

- # building signs permitted per lot

Building Signs

R1 - R6, IR1 - IR3: Residential and Island Residential Zones



1(a)

1 (a)

1 per major entrance

1 (b)

(a) A maximum of one (1) sign is allowed per lot. Such sign may be either a freestanding or a building sign.

	Single-Family Lots	PRUD's, Single-Family Subdivisions & Multi-Family Developments - Development Identification Signs
- Maximum permitted sign area	2 sq. ft.	10 sq. ft.

⁽a) A maximum of one (1) sign is allowed per lot. Such sign may be either a freestanding or a building sign.

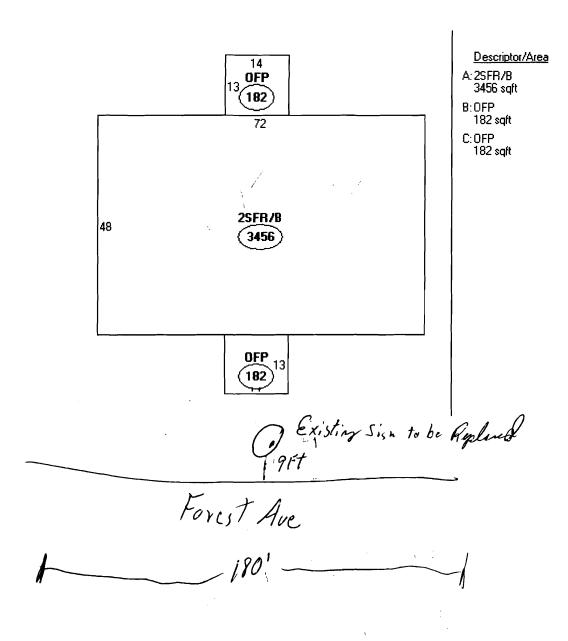
⁽b) One allowed per street frontage, provided there are no freestanding signs on the lot or development.

Signage/Awning Permit Application

If you or the property owner owes real estate or personal property taxes or user charges on any property within the City, payment arrangements must be made before permits of any kind are accepted.

Location/Address of Construction: 1390 Forest Ave.
Tax Assessor's Chart, Block & Lot Chart# Block# Lot# 294 C 068 Westbrock, ME 04092 Tax Assessor's Chart, Block & Lot Chart# Telephone: 554-2606
Lessee/Buyer's Name (If Applicable) Contractor name, address & telephone: SIGN DESIGN, INC. Per s.f. plus \$30.00/\$65.00 For H.D. signage Total Fee: \$ Awning Fee = cost of work Total Fee: \$ T
Who should we contact when the permit is ready: DIANA/ROGER phone: 856-2600
Tenant/allocated building space frontage (feet): Length: 12 Height Lot Frontage (feet) Single Tenant or Multi Tenant Lot 44 Legal D. W.
Current Specific use: Authority If vacant, what was prior use: Proposed Use: Dame 74
If vacant, what was prior use: Proposed Use: Dame Land La
Proposed awning? Yes No Is awning backlit? Yes No Height of awning: Length of awning: Depth: Is there any communication, message, trademark or symbol on it? Yes No If yes, total s.f. of panels w/communications, message, trademark or symbol: s.f. DEC 1 1 2008
Information on existing and previously permitted sign(s): Freestanding (e.g., pole) sign? Yes X No Dimensions: 3 / X X
A site sketch and building sketch showing exactly where existing and new signage is located must be provided. Sketches and/or pictures of proposed signage and existing building are also required.
Please submit all of the information outlined in the Sign/Awning Application Checklist. Failure to do so may result in the automatic denial of your permit.
n order to be sure the City fully understands the full scope of the project, the Planning and Development Department may request dditional information prior to the issuance of a permit. For further information visit us on-line at www.portlandmaine.gov , stop by the building Inspections office, room 315 City Hall or call 87+8703.
hereby certify that I am the Owner of record of the named property, or that the owner of record authorizes the proposed work and that I have been athorized by the owner to make this application as his/her authorized agent. I agree to conform to all applicable laws of this jurisdiction. In addition, if permit for work described in this application is issued, I certify that the Code Official's authorized representative shall have the authority to enter all leas covered by this permit at any reasonable hour to enforce the provisions of the codes applicable to this permit.
Signature of applicant: Date: 12/23/28
This is not a permit; you may not commence ANY work until the permit is issued.

1390

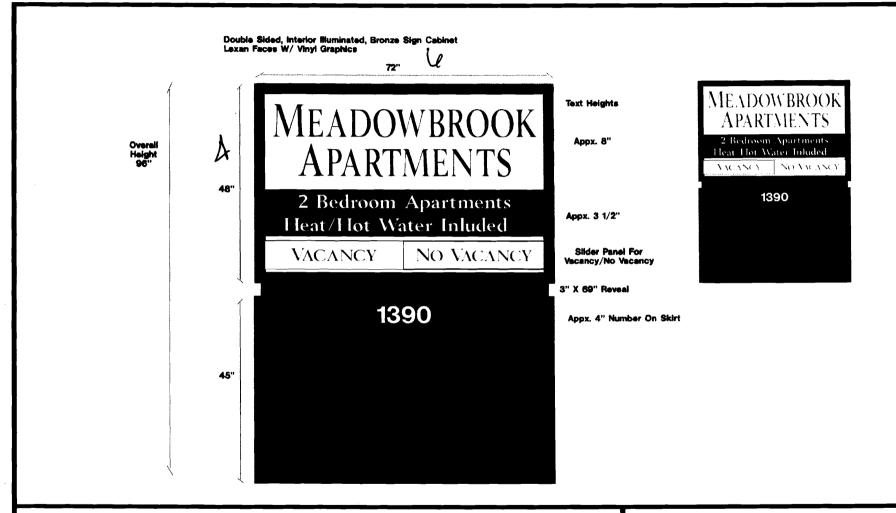


This Design Is The Property Of

Sign Design Inc.

306 Warren Ave. Portland, ME

Phone: 207-856-2600 Fax: 207-856-7600



This proof may reflect color shifts due to the color conversion from ink to paint and or vinyl. Also, PMS colors will be approximated to the best of our ability.

Customer supplied artwork files (300 dpi required) will be used as is, and Sign Design Inc. is not responsible for any faults in the design.

Any black outlines appearing on this proof are for representation only. They are to distinguish sign components such as borders, retainers, faces and reveals. Unless otherwise specified, they are not considered as part of the sign graphics.

Client: Meadowbrook

File: meadowbrook comp. 2

Date: 10-6-08

Approval:

Customer approval is a signed confirmation that dimensions, colors, spelling, graphics and all other job specifics are correct.

This is the sign we spoke of (some time ago). I know that youl said this is a the R5 district It does "clean" up the space and by usine bronze material if "blonds" more with the physical environment.

New Posts in concrete thanks, Sonotubes per Th Xistano 306 Warren Ave. Portland, ME This Design Is The Property Of Sign Design Inc. Phone: 207-856-2600 Fax: 207-856-7600 MEADOWBROOF APARTMENTS APARTMENTS Heat Hot Water Inluded VACANCY NO VICINO 1390



Sign Contractors

F.O. Box 207 Westbrook, ME 04098 (207) 856-2600 * FAX: (207) 856-7600 1-800-940-9037 signéssi@ma@e.rr.com A Full Service Sign Company

	RE:
	To Whom It May Concern:
	As the owner (or owner representative) of the property located at:
	1390 Forest Avenue Portland, ME 04103
	I authorize Sign Design Inc. to install signs/sign face replacements as detailed on attached paperwork.
	Signature Date
•	Print Name K. Shangraw

ningi redilerate ne indulivinstidance					12/04/2008				
			X (207) 781 - 3907	THIS CERT	IFICATE IS ISSU	ED AS A MATTER OF			
	-	Young Insurance				IGHTS UPON THE CE			
20	2 U.S.	. Route One, PMB 360				'E DOES NOT AMEND, FORDED BY THE POL			
Fe	res i d e	Place		POSTERIC IIII	E GOTE I GROEF	TORDED D. THE TOE		OCCUM.	
Fa	Inouth	, ME 04105		INSURERS A	FFORDING COV	ERAGE		NAIC#	
		Affordable Housing I	Preservation	INSURER A. Ve	cront Mut.]	Ins. Co.		26018	
		l: Meadow Brook Proper		INS JEEP E					
		Shangraw		LINSURER C					
		Main Street		INSUFER D					
		stbrook, MB 64098		INSURER E					
				INGS SPECIAL					
	ERAGE								
Ah M	Y REQUI	IREMENT, TERM OR CONDITION O AIN. THE INSURANCE AFFORDED	DW HAVE BEEN ISSUED TO THE IN OF ANY CONTRACT OR OTHER DO BY THE POLICIES DESCRIBED HE THAVE BEEN REDUCED BY PAID (DOUMENT WITH R REIN IS SUBJECT	ESPECT TO WHICH	1 THIS CERTIFICATE MAY	BE '	ISSUED OR	
INSR LTB	DD'L	TYPE OF INSURANCE	POLICY NUMBER	POLICY EFFECTIVE	POLICY EXPIRATION DATE (MM/DO/YY)	LIMI	TS		
		NERAL LIABILITY	BP17046462		11/14/2009	EACH O'COURRENCE	\$	1,000,000	
	X	COMMERCIAL GENERAL SYMPLETY			į	DAMAGE TORENTED	¢	50,000	
		CLAIMS MADE X COCUR				REPUISE TIPS contended MED EXP (Anyone person)	8	5,000	
A	<u> </u>					PEPSONAL & 45M INJURY	- \$	1,000,000	
••	}					GENERAL AGGREGATE	\$	2,000,000	
		NL AGGREGATE LIMIT APPLIES FER				PRODUCTS - COMPJOR AGG	-	2,000,000	
	351	1. [16]				PROCOS TO FEMERER AGO	+-	2,000,000	
		POLICY LEG LOS							
	AU	TOMOBILE LIABILITY			i	C. M.BINED SINGLE LIMIT (Eliterorient)	\$		
	<u> </u>	ATP AUTO					-		
		ALL DAVINED AUTOS	ļ		ĺ	BODIE - INJURA (Parpakson)	\$		
		SCHEDULED AUTOS	ĺ			() ac bate of t			
		HIRED AUTOS				BODLY MUS.	\$		
		NON-OWNED AUTOS			İ	(Fleu accudent)	1		
						FRORERTY DAMAGE	Τ.		
					! !	(Fier accident)	\$		
	GA	RAGE LIABILITY			1	PUTO O'NLY - EA ACCIDENT	\$		
		ANY AUTO				OTHER THAN EA ACC	\$		
_ I		1 !	! 		i	AUTO UNL" AGG	\$		
	EY	CESS/UMBRELLA LIABILITY			<u> </u>	EACH OCCURPENCE	\$		
		OCCUP CLAIMS MADE			!	AGG PEGATE	+;		
	-	J OCCOR	1		!	MONFEGAIL	+-		
		1				·	\$		
		DEDITOTIBLE.				·		·····	
		RETENTION S				WCSIAIU- OTH	\$		
		S COMPENSATION AND ERS' LIABILITY				LTORY UMUS LER	+	,,,,,,,,,,,,,,,,,,,,,,,,,,,,,,,,,,,,,,,	
	AMY FBO	PRIETOR/PARTNER/EXECUTIVE			1	EIL EACH ACCIDENT	\$		
		VEMBER EXCLUDED?	<u> </u>			ELD SEAGE - EA EMPLOYE	E \$		
	SPECAL	PROVISIONS below	i			EL DISEASC POLICY LIMIT	8		
- 1	OTHER		ļ						
		İ							
DESC	RIPTION	OF OPERATIONS / LOCATIONS / VEHICLE	ES / EXCLUSIONS ADDED BY ENDORSE	MENT / SPECIAL PRO	WISIONS				
		iem of a sign by Sign				_			
18 1	espec	ts to the sign, terti	ficate holder is also	nance as a	dditional is	sured.			
			•						
^EF	TIEICA	TE HOLDER		CANCELLAT	ION				
CER	HIFICA	TE HOLDER		CANCELLAT					
			SHOULD ANY OF THE ABOVE DESCRIBED POLICIES BE CANCELLED BEFORE THE EXPIRATION DATE THEREOF, THE ISSUING INSURER WILL ENDEAVOR TO MAIL						
	City Of Pertland 389 Congress Street Portland, ME 04101			BUT FAILURE TO MAIL SUCH NOTICE SHALL IMPOSE NO OBLIGATION OR LIABILITY OF ANY KIND UPON THE INSURER. ITS AGENTS OR REPRESENTATIVES.					
				AUTHORIZED REF					
				Jodi Tura	er/JLT	Jat X France	-		

ACORD 25 (2001/08)

©ACORD CORPORATION 1988



CITY OF PORTLAND, MAINE Department of Building Inspection

Certificate of Occupancy

Date of Issue Dilly 31

Elifa is in certify that the building, premises, or just theseof, at the above location, built—sicred changed at to use under Building Pethili No. 25 of \$42; has had final inspection, has been found to conform the name of Zoning Ordinatics and Building Code of the City, and is bereby approved, for Spanish to requirements of contract of the state of the s

Blågs, 1 thru 5

44 apartment nomplexes

imiting Conditions