Form # P 04

DISPLAY THIS CARD ON PRINCIPAL FRONTAGE OF WORK

CITY OF PORTLAND

Please Read Application And Notes, If Any, Attached

PULL DING INSPECTION

Notes, If Any, Attached	PERIM	Permit Number: 080086
This is to certify thatNEPTUNE PROPERTIES I		
has permission tonstall two (2) 3' x 4' signs		
AT 1111 WESTBROOK ST		3001003
provided that the person or persons of the provisions of the Statutes of the construction, maintenance and this department.	ine and or the Canances of	this permit shall comply with all the City of Portland regulating and of the application on file in
Apply to Public Works for street line 1930 and grade if nature of work requires such information.	refication of inspection must be an and when permitting on proceed or light of the second or light or li	A certificate of occupancy must be procured by owner before this building or part thereof is occupied.
OTHER REQUIRED APPROVALS Fire Dept. Health Dept.	AND	1 1 2/5/08
Other		Director - Building N Inspection Services
	TY FOR REMOVING THIS CARE	

City of Portland, Ma	aine - Bui	lding or Use	Permi	t Application	n Permit No:	Issue Date:	CBL:		
389 Congress Street, 04		•					207 B	001003	
Location of Construction:		Owner Name:			Owner Address:		Phone:		
1111 WESTBROOK ST NEPTUNE P		ROPERTIES LLC		120 EXCHANGI	E ST				
Business Name: Contractor Name		::		Contractor Address:	:	Phone			
Lessee/Buyer's Name		Phone:		T	Permit Type:			Zone:	
		<u> </u>			Signs - Permane	nt		A-B	
Past Use:		Proposed Use:			Permit Fee:	Cost of Work	: CEO District:	¬	
Aircraft Hangar			ar - inst	all two (2) 3' x	\$78.00		8.00 3		
		4' signs			FIRE DEPT:	Approved	INSPECTION:	- E	
					.) [Denj e ji	Use Group:	Type: 5 ?	
						<i>[]]</i>	-FRC 2	2003	
Proposed Project Description		<u> </u>			+ $/$ $/$		6-1	1	
install two (2) 3' x 4' sign					Signature:		Signature:		
motern two (2) 5 % t organ					PEDESTRIAN ACTIVITIES DISTRICT (P.A.D.)			+-	
					Action: Appro	ved 🗀 Annr	roved w/Conditions	Denied	
					"			J=201100	
Permit Taken By:	Dodg A	pplied For:	r		Signature:		Date:		
Idobson	ì	9/2008	1		Zoning	g Approval	i		
1 This permit applicat			Spe	cial Zone or Revie	ews Zoni	ng Appeal	Historic Pre	eservation	
	1. This permit application does not preclude the Applicant(s) from meeting applicable State and Federal Rules.		☐ Shoreland		☐ Variano	☐ Variance		Not in District or Landmark	
2. Building permits do septic or electrical w		plumbing,	│ □ w	etland	Miscellaneous		Does Not R	Does Not Require Review	
3. Building permits are void if work is not started within six (6) months of the date of issuance. False information may invalidate a building permit and stop all work		☐ Flood Zone ☐ Condition		onal Use	Requires Re	Requires Review			
		Subdivision		[Interpre	☐ Interpretation		Approved		
			▼ Si	te Plan Appea	人 ☐ Approv	ed	Approved w	v/Conditions	
			Maj [Minor MM	Denied		Denied	1	
			Date:	1/31/08	Date:		Date: 2/5	108	
			٦	J. Andr	auz				
				-					
•									
			(ERTIFICATI	ON				
I hereby certify that I am	the owner of	f record of the na				s authorized b	by the owner of reco	ord and that	
I have been authorized by	the owner t	o make this appl	ication	as his authorize	d agent and I agree	to conform to	o all applicable laws	s of this	
jurisdiction. In addition,									
shall have the authority to such permit.	enter all are	eas covered by st	ich peri	nit at any reason	nable nour to enfor	ce the provis	ion of the code(s) a	pplicable to	
SIGNATURE OF APPLICANT				ADDRES	S	DATE	PHO	ONE	
				- <u>-</u>					
RESPONSIBLE PERSON IN C	CHARGE OF V	VORK, TITLE				DATE	PHO	ONE	

Signage/Awning Permit Application

If you or the property owner owes real estate or personal property taxes or user charges on any property within the City, payment arrangements must be made before permits of any kind are accepted

property within the City, payment	arrangements must be made be	fore permits of any kind are accepted.
Location/Address of Construction:	1-1123 WESTBROOK	· 37.
Tax Assessor's Chart, Block & Lot	Owner:	Telephone:
Chart# Block# Lot#	CITY OF PORTLAND	775.2100
Lessee/Buyer's Name (If Applicable)	Contractor name, address & telepho	
NEPTUNE AIRCRAFT, LLC		Per s.f. plus \$30.00/\$65.00
150 EXCHANCE 21	SUME AS FERRE	For H.D. signage= Total Fee: \$
PORTLAND, WE. 04101		Awning Fee= cost of work
1 000 C1110 , W.S. 0 1101		Total Fee: \$
Who should we contact when the permit is read	y: MIKE SCARKS pho	ne: 775 Z100
Tenant/allocated building space frontage (f Lot Frontage (feet)	eet): Length: 126' Height 7	<u>24'</u>
Lot Frontage (feet)	Single Tenant or Multi Tenant Lot	2 TEMPES BUILDING
Current Specific use: AIRCRAFT		·
If vacant, what was prior use:Proposed Use:		
Information on proposed sign(s): Freestanding (e.g., pole) sign? Yes Bldg. wall sign? (attached to bldg) Yes	No Dimensions proposed:	3 Hx H W Height from grade: 8'
Proposed awning? Yes No Is aw Height of awning: Length of Is there any communication, message, tradem If yes, total s.f. of panels w/communications,	awning: Depth: Depth: No _	
Information on existing and previously perm. Freestanding (e.g., pole) sign? Yes Bldg. wall sign? (attached to bldg) Yes Awning? Yes No Sq. ft. are	No Dimensions:	_
A site sketch and building sketch showing e Sketches and/or pictures of proposed signa		
Please submit all of the information of Failure to do so may result in the aut	_	Application Checklist.
·	• •	
In order to be sure the City fully understands the additional information prior to the issuance of a		
Building Inspections office, room 315 City Hall		
I hereby certify that I am the Owner of record of the authorized by the owner to make this application as has permit for work described in this application is issue areas covered by this permit at any reasonable hour to	is/her authorized agent. I agree to conform d, I certify that the Code Official's authoriz	n to all applicable laws of this jurisdiction. In addition, it ed representative shall have the authority to enter all
Signature of applicant:	Luh	Date: 1/29/08
This is not a permit-	you may not commence ANY work u	1 1
ustrading - frontage > 200. Wea		3×1=12 ¢ 0k.
~ 1 marie - Umilato, as.	7' 111	11: ov

City of Portland, Maine - Building or Use Permit				Permit No:	Date Applied For:	CBL:	
389 Congress Street, 04101 Tel: (207) 874-8703, Fax: (207) 874-8716				08-0086	01/29/2008	207	B001003
Location of Construction: Owner Name: O				Owner Address:		Phone:	
1111 WESTBROOK ST	NE	EPTUNE PROPERT	IES LLC	120 EXCHANGE	ST		
Business Name:	Con	tractor Name:		Contractor Address:		Phone	
Lessee/Buyer's Name	Pho	ne:		Permit Type:			
				Signs - Permanent	<u>t</u>		
Proposed Use:			Propose	d Project Description:			
Aircraft Hangar - install	two (2) 3' x 4' sig	gns	install	two (2) 3' x 4' sign	s		
Dept: Zoning Note: Two freestanding and she approved		ermitted in the A-B z		Ann Machado to Deb Andrews in	Approval D n planning division,		01/31/2008 Issue:
Dept: Building Note:	••	oved with Conditions		Tammy Munson	Approval D		02/05/2008 Issue: ✓
1) Signage Installation t	o comply with C	hapter 31 of the IBC	2003 building	code.			
Dept: Planning Note:	••	oved with Conditions		Deborah Andrew	11		01/31/2008 Issue: ✓
1) This permit is being a	pproved with the	e understanding that	there will be no	o illumination of the	e signs.		
2) This permit is being a	pproved with the	e condition that the t	wo signs are co	oordinated in size, s	shape and post heigh	ts.	

Comments:

1/29/2008-amachado: Left message for Mike Scarks at Neptune Properties. Told him that the ordinance only allows one free staniding sign. What do the signs say?

1/30/2008-amachado: Mike Scarks submitted pictures of the propsed signs. It needs to go to Deb Andrews because the ordinance only allows one freestanding sign per lot in the A-B zone.



NEPTUNE PROPERTIES, INC.

120 EXCHANGE STREET

PORTLAND, MAINE 04101

TO: ANN:

FROM. MIND SCAPUS

RE. 51610 PERMIT 1111-1123 WESTBROOKST.

ANN, ATTACUSO ARE 4 DRAFT SLOWS FOR THE MORTHERN DRIVEWER PARKING

FOT THRE WAS USZIGNED AN YODGESS OF 1153 MESTBROOK ST.

(THE ONE WITH THE ASTERISK IS FAUDRED)

I ALSO INCLUDED A SKETCH OF THIS SIGN AT WY END WHICH

BE JIMILAG IN STYLE. THIT! ADDREST 13 1111 MEZIBROOK ST.

ALSO INCLUDED A FULL SIZE THE PLAN THAT Show BELLEN

The GOOMETS OF THE SITE ALONE WITH THE MAIN EMPLY DONES.

WESTBROOK ST + YOUGH BIRD RD. ACTUALLY COME TOGETHER AT IN STE

DOES THIS HOLP.

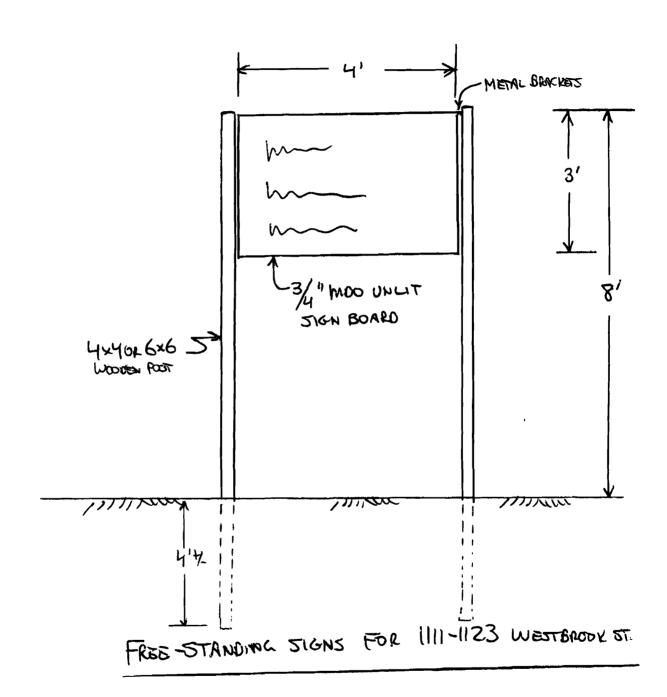
I'M AWAY THE WED 2/4 BUT ALWAYS AVDILABLE BY PHONE C 7752100.

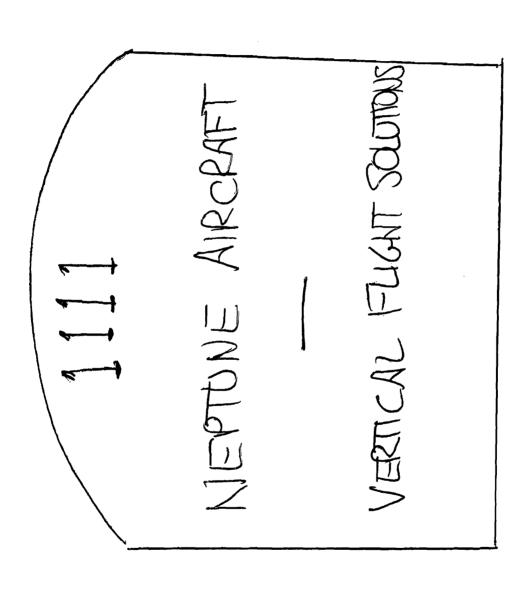
> THINKS, MYB

> > JAN 3 0 2008

OFFICE: 207-775-2100

FAX: 207-874-6988





Seacoast Flight

AIRCRAFT RENTAL FLIGHT TRAINING

Seacoast Flig

AIRCRAFT RENTAL

SFLIGHT TRAINING

Seacoast Flight

VIRCRAFT RENTAL FLIGHT TRAINING

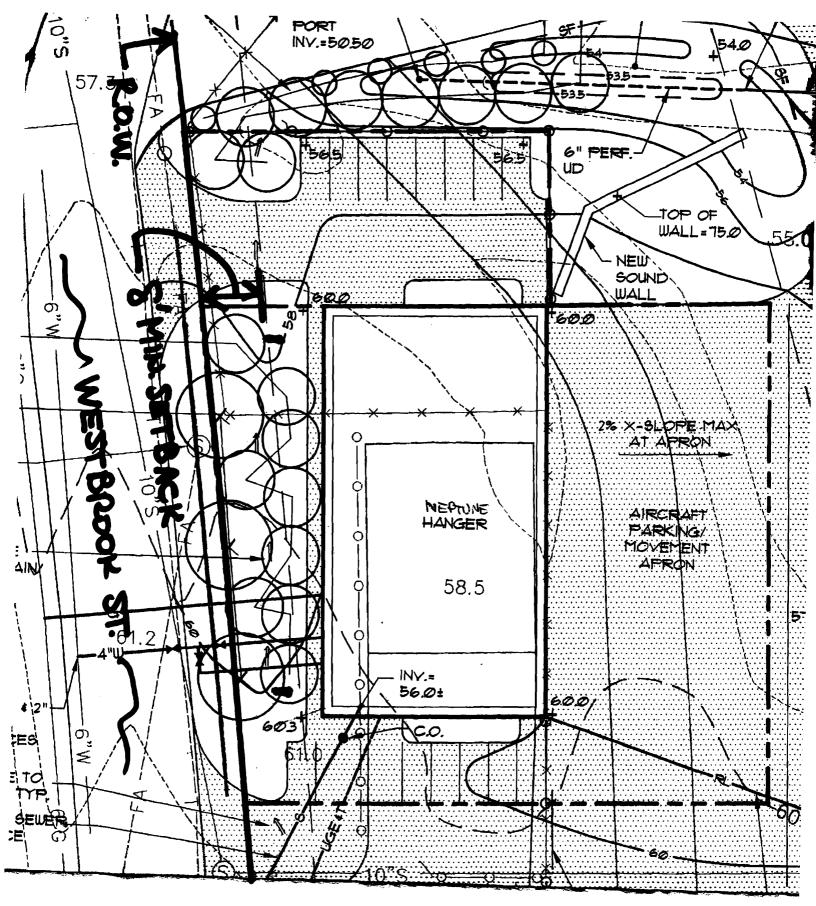
Seacoast Flight

AIRCRAFT RENTAL FLIGHT TRAINING

111

TO STATE OF THE PARTY OF THE PA

314



SITE PLAN. NEPTONE HANGAR 1111-1123 WESTBROOK ST. PORTLAND, ME, 04102

SCALE: 1"=30"

From:

Ann Machado

To:

Deb Andrews

Date:

1/30/2008 12:24:25 PM

Subject:

Sign appeal

Deb -

I have a sign application for two freestanding signs at 1111 Westbrook Street at the airport. The A-B zone only allows for one freestanding sign, so they want to appeal to you. I have the information to show you.

Thanks, Ann

Table 2.7 irport Business (AB) Zone

Freestanding Signs

	Facing street frontage < 200'	Facing street frontage ≥ 200'
Area	32	65
Height	16	16
Setback	5	5
# Permitted per lot	1(a)	1(a)

⁽a) If lot fronts on more than one street, one freestanding sign is permitted for each additional frontage, provided such signs are not readily concurrently visible.

Building Signs

Maximum cumulative area of all building signs	na
Sq. ft. per linear foot of building facade on which sign will be placed - or -	2 sq. ft.; or
Maximum % of wall area on which sign(s) is(are) to be placed	6%
# building signs permitted per lot	1 per building facade facing an abutting street + 1 additional



Signage/Awning Permit Application Checklist

All of the following information is required and must be submitted. Checking off each item as you prepare your application package will ensure your package is complete and will help to expedite the permitting process.

	Certificate of Liability listing the City as additional insured if any portion of the sign abuts or encroaches on any public right of way, or can fall into any public right of way.
	Letter of permission from the owner indicating the permissions granted and the tenant/space building frontage.
₩	A sketch plan of lot indicating location of buildings, driveways and any abutting streets or rights of way, lengths of building frontages, street frontages and all existing setbacks. Please indicate on the plan all existing and proposed signs with their dimensions and specific locations. Be sure to include distance from the ground and building façade dimensions for any signage attached to the building.
	A sketch or photo of any proposed sign(s) indicating content dimensions, materials, source of illumination, construction method as well as specifics of installation/attachment.
	Certificate of flammability required for awning or canopy.
	A UL# is required for lighted signs at the time of final inspection.
✓	Pre-application questionnaire completed and attached.
	Photos of existing signage
<u>v</u>	Details for sign fastening, attachment or mounting in the ground.

Permit fee for signage or awning-with-signage: \$30.00 plus \$2.00 per square foot of sign.

Permit fee for awning-without-signage is based on cost of work: \$30.00 for the first \$1,000.00, \$10.00 per additional \$1,000.00 of cost.

Base application fee for any Historic District signage is \$65.00.