				PERMIT	ISSUED	
City of Portland, Maine 389 Congress Street, 04101	_		1 00	o: Issue Date:	СВ1 2 () ^{2() (2} 130 H0 8001	
Location of Construction:	Owner Name:		Owner Addr		Phone	
736 Forest Ave	Babbitt Edward	d M Sr &	736 Forest	Ave CITY OF	PORTEGAND 1757	
Business Name:	Contractor Name		Contractor A	ddress:	Phone	
	Applicant		Portland			
Lessee/Buyer's Name	Phone:		Permit Type: Signs - Si		Zone: B-2	
Past Use:	Proposed Use:		Permit Fee:	Cost of Work:	CEO District:	
Hair & Body Salon			\$. FIRE DEPT	A Media	3 ISPECTION: Ise Group: Type: Signature:	
Proposed Project Description:			┥ ,	N/ / / ` \		
Install a 36"x24" sidewalk sig	gn.		Signature: PEDESTRIA	Si AN ACTIVITIES DISTRI	ignature: (CT (P.A.D.)	
			Action:	Approved Approv	ved w/Conditions Denied	
Permit Taken By:	Date Applied For:		Signature:	Coning Approval	Date:	
jmy	06/18/2002		Z.	Minig Approvai		
1. This permit application of	loes not preclude the	Special Zone or Re	views	Zoning Appeal	Historic Preservation	
Applicant(s) from meeting Federal Rules.		☐ Shoreland		Variance	Not in District or Landmar	
Building permits do not septic or electrical work.	Wetland		Miscellaneous	☐ Does Not Require Review		
3. Building permits are void if work is not started within six (6) months of the date of issuance. False information may invalidate a building permit and stop all work		Flood Zone Conditional Use		Requires Review		
		Subdivision A		Interpretation	Approved	
		Site Plan	SW]	Approved	Approved w/Conditions	
		Maj Minor M	M	Denied	☐ Denied	
		Date:	O D Deate:		Date:	
I hereby certify that I am the of I have been authorized by the jurisdiction. In addition, if a jurisdiction if a jurisdiction in addition, if a jurisdiction in addition, if a jurisdiction in addition in a jurisdiction.	owner to make this appl permit for work describe	ication as his authorized in the application is	t the proposed zed agent and s issued, I cert	I agree to conform to tify that the code office	all applicable laws of this	
SIGNATURE OF APPLICANT		ADDRI	ESS	DATE	PHONE	

Fage & Cub. Grainly

Dan Houly Ins.

THIS IS NOT A PERMIT/CONSTRUCTION MAY NOT COMMENCE UNTIL THE PERMIT IS ISSUED

02-068

Signage Application

If you or the property owner owes real estate or personal property taxes or user charges on any property within the City, payment arrangements must be made before permits of any kind are accepted.

tal Square Footage of Proposed Struct	,	land Me.
36 x 24	ture Square Footage of Lot	
nx Assessor's Chart, Block & Lot hart# Block# Lot# 130 H 018	Owner: Arthur Daignault	Telephone: 1-802 843 1757
ssee/Buyer's Name (If Applicable) Linda (Babbitt	Applicant name, address & telephone:	Total s.f. of signage x 1.00 per s.f. \$_\(\ldot\), plus \$30.00 base fee Fee: \$
urrent use: <u>Havr + Body So</u>	don	
the location is currently vacant, what w	vas prior use:	
oproximately how long has it been vac oposed use:	11/4	
A Lami	2 36' x 24' sude	wach sig
ontractor's name, address & telephone	∋ :	
ho should we contact when the permialling address: \mathcal{F}	it is ready: Rabbit (abb)	_
e will contact you by phone when the	permit is ready. You must come in and any work, with a Plan Reviewer. A stop v	pick up GIBY OF BUILDING INSPEC pick up GIBY OF HORDAND , WE vork order will be issued [] JAN 8 0007
HE REQUIRED INFORMATION IS NOT INC	CLUDED IN THE SUBMISSIONS THE PERMIT W	WEGELVE!

I hereby certify that I am the Owner of record of the named property, or that the owner of record authorizes the proposed work and that I have been authorized by the owner to make this application as his/her authorized agent. I agree to conform to all applicable laws of this jurisdiction. In addition, if a permit for work described in this application is issued, I certify that the Code Official's authorized representative shall have the authority to enter all areas covered by this permit at any reasonable hour to enforce the provisions of the codes applicable to this permit.

1		 1					
	Signature of applicant:	nda (<u> </u>	Ballit	Date:	6-17-02	
						•	

This is NOT a permit, you may not commence ANY work until the permit is issued. If you are in a Historic District you may be subject to additional permitting and fees with the Planning Department on the 4th floor of City Hall

SIGNAGE PRE-APPLICATION

PLEASE ANSWER ALL QUESTIONS

I LEASE ANSWER ALL QUESTIONS
ADDRESS: 7310 Forest AUD. ZONE: B-2
OWNER: Acthor Darquault
APPLICANT: Linda Babbitt
ASSESSOR NO
PLEASE CIRCLE APPROPRIATE ANSWER
SINGLE TENANT LOT? YES NO MULTI-TENANT LOT? YES NO FREESTANDING SIGN? (ex. Pole Sign) YES NO DIMENSIONS
*** TENANT BLDG. FRONTAGE (IN FEET): *** REQUIRED INFORMATION AREA FOR COMPUTATION

YOU SHALL PROVIDE:

A SITE SKETCH AND BUILDING SKETCH SHOWING EXACTLY WHERE EXISTING AND NEW SIGNAGE IS LOCATED MUST BE PROVIDED. SKETCHES AND/OR PICTURES OF PROPOSED ARE ALSO REQUIRED.

SIGNATURE OF APPLICANT:_	DATE
--------------------------	------

	JUN-18-2002 08:40	2077742869			2077742869	P.01/01
_		IFICATE OF LIAE			l l	DAYE (MRI/DD/YY) 06/18/2002
DA 21	DUCER (207)774-2617 NIEL T. HALEY AGENCY 1/2 Eastern Promenade	FAX (207)774-2869	ONLY AND HOLDER. T	CONFERS NO RI HIS CERTIFICAT	ED AS A MATTER OF INI IGHTS UPON THE CERT E DOES NOT AMEND, E FORDED BY THE POLIC	IFICATE EXTEND OR
Po	ort)and, ME 04101			INSURERS	AFFORDING COVERAG	E
INSL	RED IN FOCUS		INSURER A:	PEERLESS INS	URANCE COMPANY	
	DBA LINDA BABBITT		INSURER B:			
	736 FOREST AVENUE		INSURER C			
1	PORTLAND, MAINE 04	103	INSURER D			
پ	VERAGES		INSURER E			
T A	HE POLICIES OF INSURANCE LIBTED NY REQUIREMENT, TERM OR CONDI AY PERTAIN, THE INSURANCE AFFO DLICIES, AGGREGATE LIMITS SHOW	D BELOW HAVE BEEN ISSUED TO THE HE ITION OF ANY CONTRACT OR OTHER DO PROED BY THE POLICIES DESCRIBED HE IN MAY HAVE BEEN REDUCED BY PAID O	CUMENT WITH RES REIN IS SUBJECT TO	PECT TO WHICH TO DALL THE TERMS,	HIS CERTIFICATE MAY BE II EXCLUSIONS AND CONDIT	SSUED OR IONS OF SUCH
LTR		POLICY NUMBER BOP9092955	07/03/2001	07/03/2002	LIMIT EACH OCCURRENCE	
	GENERAL LIABILITY COMMERCIAL GENERAL LIABILITY	BOV 3032333	07/03/2002	07/03/2003		1,000,000
l	CLAIMS MADE X OCCUR		01/03/2002	07/03/2003	FIRE DAMAGE (Any one fire) MED EXP (Any one person)	s 50,000
A					PERSONAL & ADV INJURY	1,000,000
``					GENERAL AGGREGATE	\$ 2,000,000
}	GENL AGGREGATE LIMIT APPLIES PER				PRODUCTS - COMPANY AGG	1,000,000
	POLICY PRO-			!		
	AUTOMOBILE LIABILITY ANY AUTO				COMBINED SINGLE LIMIT (Ea accident)	\$
	ALL OWNED AUTOS SCHEDIALED AUTOS				BODILY INJURY (Per person)	8
	HIRED AUTOS NON-OWNED AUTOS				BODILY INJURY (Per accident)	5
					PROPERTY DAMAGE (Per socident)	3
	GARAGE LIABILITY				AUTO ONLY - EA ACCIDENT	\$
	ANY AUTO				OTHER THAN EA ACC	
-					700	
	OCCUR CLAIMS MADE		{		EACH OCCURRENCE	\$
ł	COMMON MADE				AGGREGATE	8
l	DEDUCTIBLE				-	3
l	RETENTION &	1				3
	WORKERS COMPENSATION AND				WC SYATU- IDTH-	
1	EMPLOYERS LIABILITY				E.L. EACH ACCIDENT	3
			ļ		E.L. DISEASE - EA EMPLOYEE	\$
		<u>'</u>			E.L. DISEASE . POLICY LIMIT	S
	OTHER					
NAM	CHIPTION OF OPERATION PLOCATIONS AND STATE OF THE STATE O	ENCLESFICEUSIONS ADDRESS BY ENCORESME D'SHOWING LIMITS AT POLICY SURANCE UNDER THE POLICY A HUE, PORTLAND, MAINE	INCEPTION DO	ATE. THE CI HE SIGN INST	TY OF PORTLAND, M ALLATION BY THE I	IAINE IS INSURED

CITY OF PORTL	AND, MAINE
ATTN: GAIL	•
389 CONGRESS	STREET
PORTLAND, ME	

ADDITIONAL INSURED; INSURER LETTER

CERTIFICATE HOLDER

CANCELLATION

SMOULD ANY OF THE ABOVE DESCRIBED POLICIÉS DE CANCELLED DEFORE THE EXPIRATION DATE THEREOF, THE ISSUING COMPANY WILL ENDEAVOR TO MAIL.

OAYS WRITTEN NOTICE TO THE CERTIFICATE HOLDER NAMED TO THE LEFT.
BUT FAILURE TO MAIL SUCH NOTICE SHALL IMPOSE NO OBLIGATION OR LIABILITY
OF ANY KIND UPON THE COMPANY, ITS AGENTS OR REPRESENTATIVES.

AUTHORIZED REPRESENTATIVE

TOTAL P.01

MORTGAGE LOAN INSPECTION

Cumberland Title Company

Borrower(S): Edward M. Babbitt, Sr. and

Linda C. Babbitt

St. No.: 00736 Street: Forest Ave. Town: Portland, ME

NOTE:

Source Deed Bk. 04422 Pg. 00100

P.O. Box 4843 Portland, ME 04112

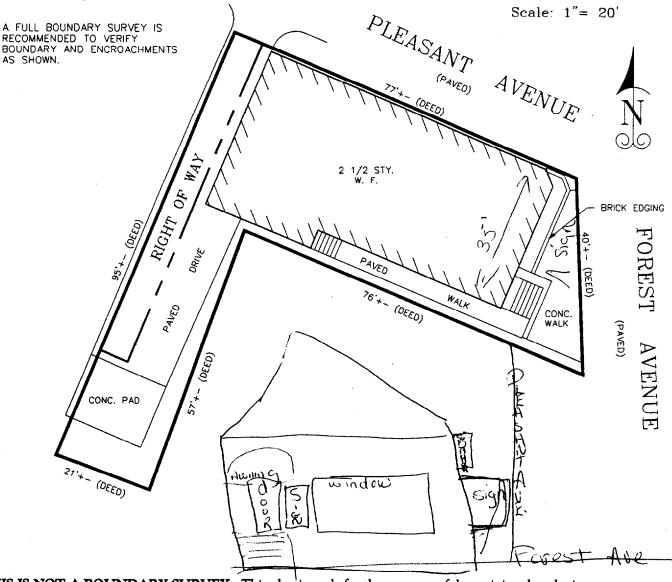
1-207-774-1773 1-207-774-2278 (fax) CL No.:

Job No.: CTC05-20.

Date: 6/20/96 County: Cumberland

Plan Bk. Pg.

Lot(S):



NOTE: THIS IS NOT A BOUNDARY SURVEY. This plan is made for the purposes of determining that the improvements are within the apparent boundary lines. THE PREPARER IS NOT LIABLE FOR ANY OTHER USE BY ANY OTHER PERSON OR ENTITY.

CERTIFICATON: I hereby certify to *G. E. Capital*, and its mortgage title insurer that based upon inspection made with reasonable certainty, that:


- a) this plan was made from an inspection of the site.
- b) there ARE NO apparent violations of municipal ordinances regarding building setbacks in effect at time of construction.
- c) the principal structure(s) located on the premises ARE NOT in a flood hazard zone as delineated on the flood maps used by the Federal Emergency Management Agency.



To Whom it May Concern

This letter is to certify that Linda Babbitt has permission to add Signage at the property located at 736 Forest Ave., Portland, Me. 04103

artin C. Daignant



EXTRA LARGE OUTDOOR SIGNBOARD

This roadside-style sign can be seen from a country mile. Double-sided 4' W x 3' H message board. Heavy-duty steel frame adjusts from 3' to 5' high. Includes 525 6" and 4" high letters, numbers, symbols. Ships UPS.

18-220 Outdoor Signboard \$319.00 ea.



A-FRAME SIGN - Back-to-back changeable sign panels each 41"H x 21" W. Sturdy metal frame. Includes 300 4" Letters, Numbers, Symbols.

18-119 A-Frame Sign \$119.00 ea.



"THE SWINGER" SWINGING SIGN — Double sided changeable sign panels each 36"H x 24"W. Suspended from sturdy tubular metal frame. Includes 365 Letters, Numbers,

18-155 Swinger Swinging Sign \$119.00 ea.



A-FRAME WRITE-ON/WIPE-OFF SIGN Back-to-back acrylic coated dry-erase board panels, each 41"H x 21" wide.

Sturdy metal frame. Includes 4 dry-erase markers (black, red, blue, green). Erase with soft dry cloth.

A-Frame Write-on/Wipe-off Sign Board \$119.00 ea.

WINDOW OR WALL CHANGEABLE SIGN PANELS Horizontal Signboard Kit (36"W x 21"H) ft vertical panels, - Buy rease your messaging power. 8-512 Vertical Signboard Kit (21"W x 36"H) w/165 4" Letter kit \$36:95 a

REPLACEMENT PANELS - SIGN PROTECTOR PANELS - EXTRA LETTERS

PLASTIC SIGN PROTECTOR PANELS

Clear plastic panels slips in front of your message panels. Helps protect letters from being erased, lost or rearranged.

18-139 21" x 36" Clear plastic panels for A-Frame Signs \$9,95 set of 2

18-156 4' x 3' Clear plastic panels for Outdoor Signboard.

\$19.95 set of 2


ABC123.\$! ABC123.\$! ABC123.\$! ABC123.\$! ABC123.\$!

18-501 2" Black Letters set of 200\$16.65 set

18-502 2" Red Letters Set of 200	\$16.65 set
18-503 4" Black Letters set of 165 18-504 4" Red Letters Set of 165 18-507 4" Blue Letters Set of 165	\$19.95 set
18-505 6" Black Letters Set of 180 18-506 6" Red Letters Set of 180	

REPLACEMENT LETTER PANELS FOR SSW SIGNS

18-508 36"W x 21"H Horizontal Panel for Lighted Sign ..\$19.95 ea. 18-509 21"W x 36"H Vertical Panel for A-Frame Sign\$19.95 ea.



18-120

FOUR-IN-ONE SIGN - Four panels, each 6" H x 36"L comes with 160 4"H letters, numbers, symbols. Panels can be used individually or together, as shown. 18-120 Four-In-One Sign \$44.00 ea.

LIGHTED CHANGEABLE SIGN

Big lighted sign has power to get your message noticed - you can even make it FLASH! 21"H x 36"W x 5"D. Sturdy metal frame. Includes over 550 2", 4" and 6" changeable letters — plus numbers and symbols. Uses two standard 60w bulbs, included. Eyebolts on top for hanging.

18-123 Lighted Sign

\$119.00 ea.



WARRANTY DEED

KNOW ALL MEN BY THESE PRESENTS, that NORMAN L. SULLIVAN of Gorham, Maine, for consideration paid, grants to EDWARD M. BABBITT, SR. and LINDA C. BABBITT, whose mailing address is 42 Mellen Street, Portland, Maine 04101, as joint tenants, with WARRANTY COVENANTS, the land in Portland, County of Cumberland and State of Maine, more particularly described below.

A certain lot or parcel of land, with the buildings thereon, situated in Portland, County of Cumberland and State of Maine, bounded and described as follows:

Beginning at a point formed by the intersection of the westerly line of Forest Avenue with the southerly side of Pleasant Avenue; thence northwesterly by said southerly side of Pleasant Avenue seventy-seven and twelve one hundredths (77.12) feet to a point; thence southwesterly at an angle of 89° 50' ninety-four and eighty-six one hundredths (94.86) feet to a point; thence easterly twenty and eight tenths (20.8) feet to a point; thence northeasterly by a fence fifty-seven (57) feet to a point; thence easterly seventy-six and forty-one one hundredths (76.41) feet to said westerly side of Forest Avenue; thence northerly by said westerly side of Forest Avenue forty and thirty-one hundredths (40.31) feet to Said property is conveyed the point of beginning. subject to a right of way six and two tenths (6.2) feet in width extending southwesterly along the northwesterly line of said property a distance of seventy-one feet four inches (71' 4") from said southerly side of Pleasant Avenue.

Excepting and reserving, however, the right of way granted to Dennis D. Graham, et al., dated November 14, 1969, recorded in Book 3110, Page 57 on the westerly side of said premises.

The above-described premises were acquired by Louise K. Sullivan under the Last Will and Testament of the said Darrell N. Sullivan.

This conveyance is subject to a mortgage held by Deering Savings and Loan Association, which the grantee assumes and agrees to pay.

Being the same premises conveyed to the Grantor herein by deed of Louise K. Sallivan, dated May 17, 1979, and recorded in the Cumberland County Registry of Deeds Book 4422, Page 100.

BK 12600PG 095

IN WITNESS WHEREOF, the said Norman L. Sullivan has set his hand this 3/C day of June, 1996.

Witness

Norman L. Sullivan

STATE OF MAINE COUNTY OF CUMBERLAND

June 3, 1996

Then personally appeared before me Norman L. Sullivan, and acknowledged the foregoing instrument to be his free act and deed.

Before me,

Notary Public No

Printed name of person taking acknowledgment

RECEIVED
RECORDED REGISTRY OF DEEDS
SS JUL -5 AN IO: 25
COMBERLAND COUNTY

ALAB COMME



CITY OF PORTLAND, MAINE

Department of Building Inspections

June 18 2002
Received from William Capation
Location of Work 736 Freet (Live
Cost of Construction \$ SF. Day Permit Fee \$ 36.00
Building (IL) Plumbing (I5) Electrical (I2) Site Plan (U2)
Other
CBL: 130 HOIE
Check #: Total Collected s 3600

THIS IS NOT A PERMIT

No work is to be started until PERMIT CARD is actually posted upon the premises. Acceptance of fee is no guarantee that permit will be granted. PRESERVE THIS RECEIPT. In case permit cannot be granted the amount of the fee will be refunded upon return of the receipt less \$10.00 or 10% whichever is greater.

WHITE - Applicant's Copy YELLOW - Office Copy PINK - Permit Copy