
Summary of Planning Workshop Spring 2009





~EBNO-Incorporated May 2007~

- Create & maintain a safe neighborhood
- Take advantage of funding opportunities for neighborhood revitalization
- Help low income elderly & disadvantaged members of the community to thrive
- Improve quality of life for all residents
- Ensure adequate representation in all city matters
- Create sense of community within the neighborhood while preserving and respecting the cultural and socioeconomic diversity of its population

Planning Workshop at the Muskie School...

Research Techniques

To gather info about East Bayside we:

Corresponded with great resources

EBNO, PHA, Councilor Donoghue, Franklin Arterial Study Group, Root Cellar, PHS...

Attended meetings

EBNO, Bayside trail, Open Space Design Committee, Franklin Street Reclamation Authority, Tenant Council, Franklin Arterial Study Group

Conducted surveys with business owners

Used Portland Tax Assessors data to outline land use

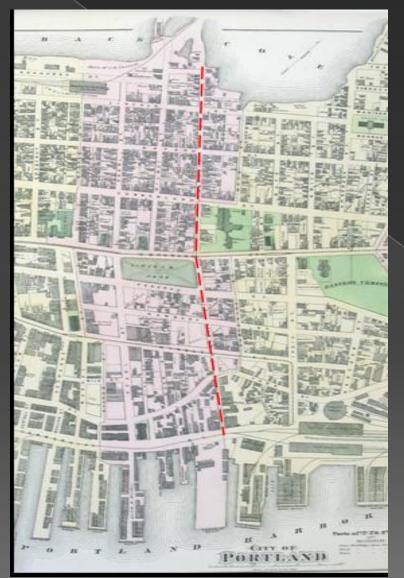
Compiled background research

zoning, relevant areas of Portland's comprehensive plan, census data, major institutions in the area, social services and artistic endeavors, old maps, and old photos of Franklin Street and Congress Street

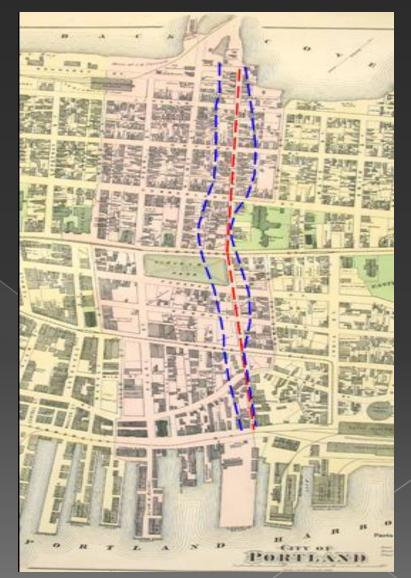
Ingredients for a good neighborhood: East Bayside is Well Stocked!

- Diversity
- Green Space
- Good use of old buildings
- Concentration urban density
- Variety of routes and transportation
- Small blocks and Interconnected Streets

East Bayside before Franklin Art



East Bayside after Franklin Art

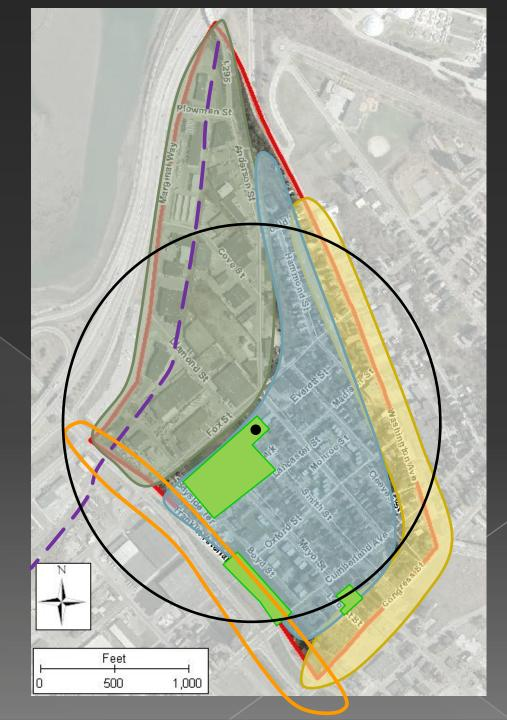


PORTLAND MAINE



YOUR NEIGHBORHOOD

Commercial District Residential District Lower Bayside District **Franklin Arterial Bayside Trail** Parks 5-Minute Walk



Our analysis:

Residential district background

• Surveys:

- Commercial district survey
- Lower bayside district survey

Neighborhood meeting

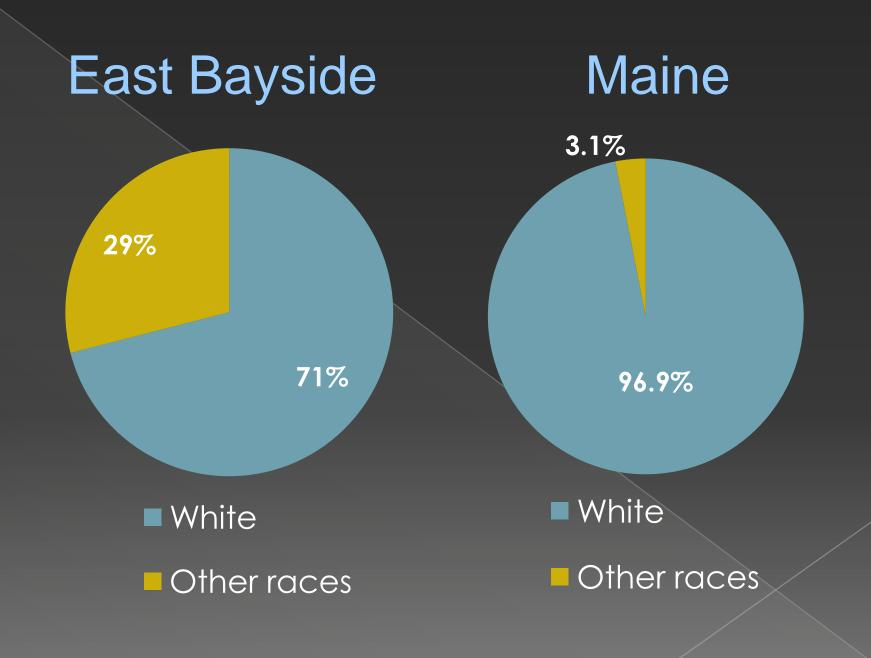
- Exercise 1
- Exercise 2
- Exercise 3
- Portland High meeting
- Recommendations



RESIDENTIAL DISTRICT

- Approximately 20 housing units per acre of land
- 196 Public Housing units (PHA & PROP)
- 21 countries of origin represented (PHA survey 12/08)
- 48% chance that any two residents who randomly meet will be of a different race (2000 census)

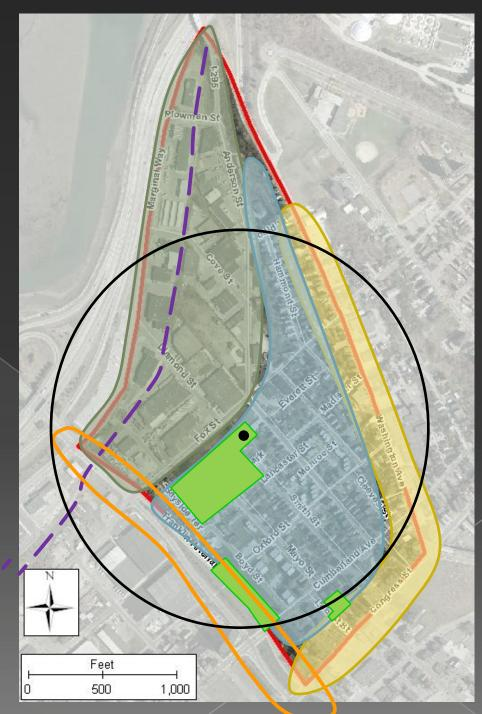




And just a 5 min walk away...





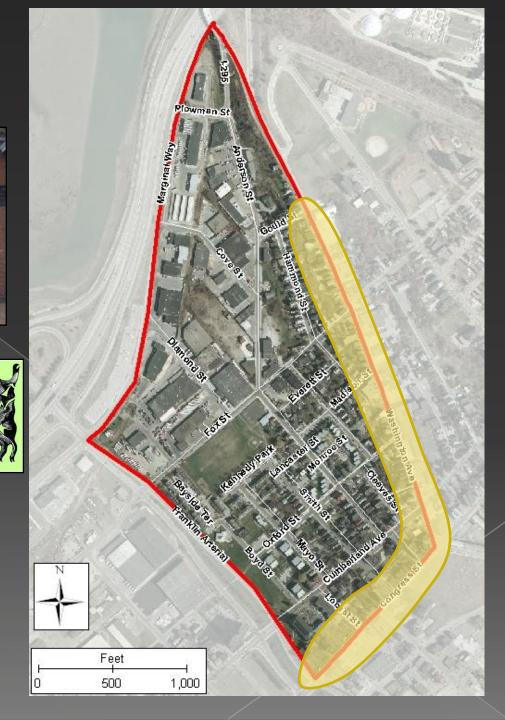


COMMERCIAL DISTRICT Survey...

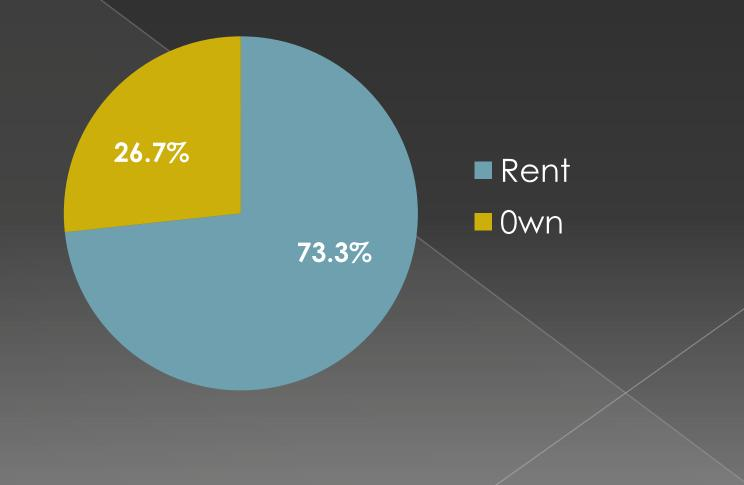


North Star Music Cafe

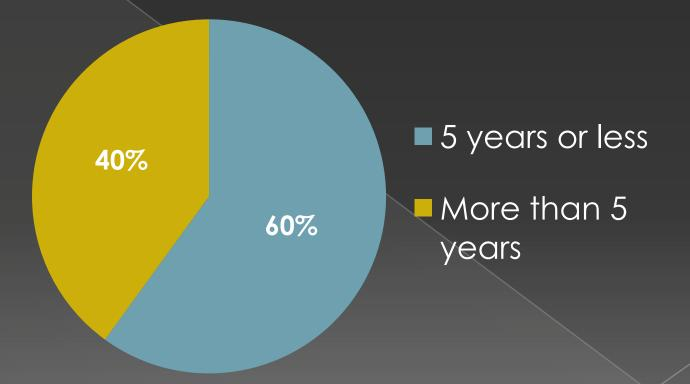
Earth & Soul



Businesses surveyed in commercial district: Rent or own building



Businesses surveyed in commercial district: Years in Business



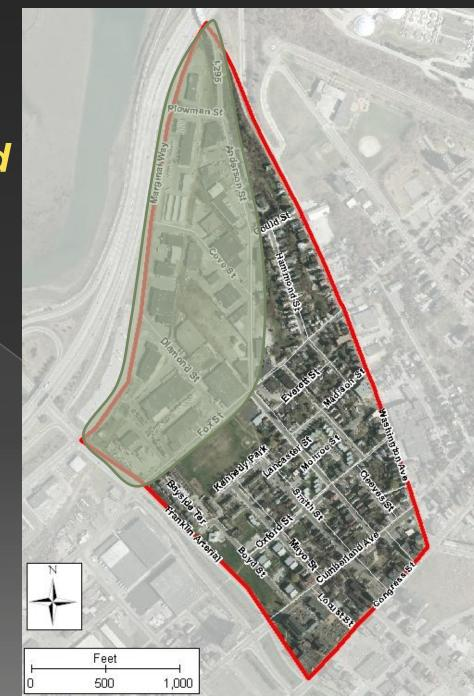
LOWER BAYSIDE DISTRICT 40 businesses surveyed

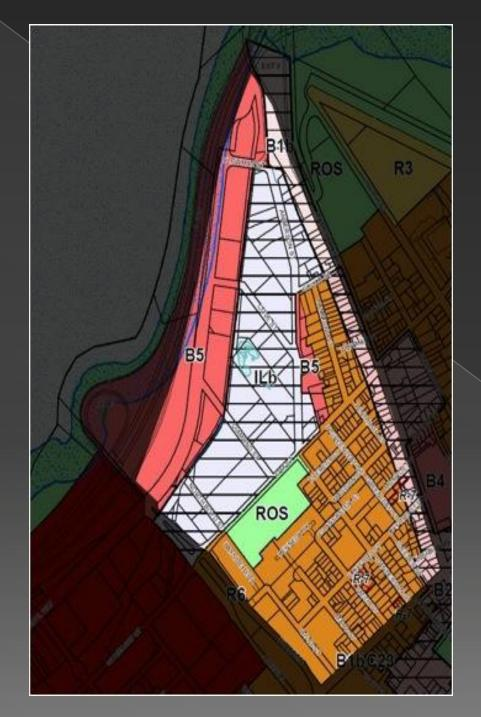
Variety of different uses:

- Manufacturing and retail
- Old and new
- Small and large
- Local and chains

Locus for:

- Building and electrical supplies
- Business startups
- Art studios





Currently zoned:

• I-Lb Low Impact Industrial Zone

• B5 Business Zone

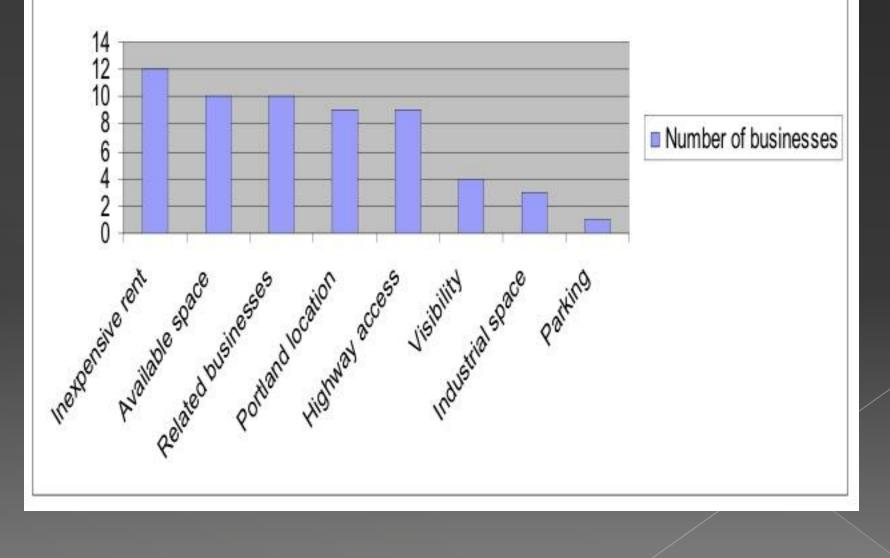




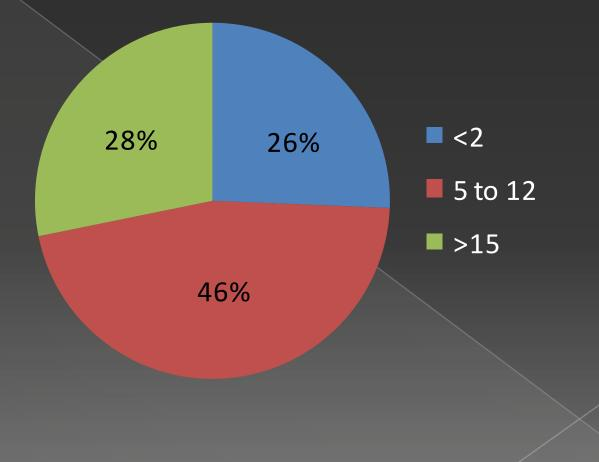




Factors Determining Choice of Business Location



Years in Business



Summary of EBNO/PHA meeting April 21,2009...



EXERCISE 1:

Placing red and green dots to identify assets and liabilities...



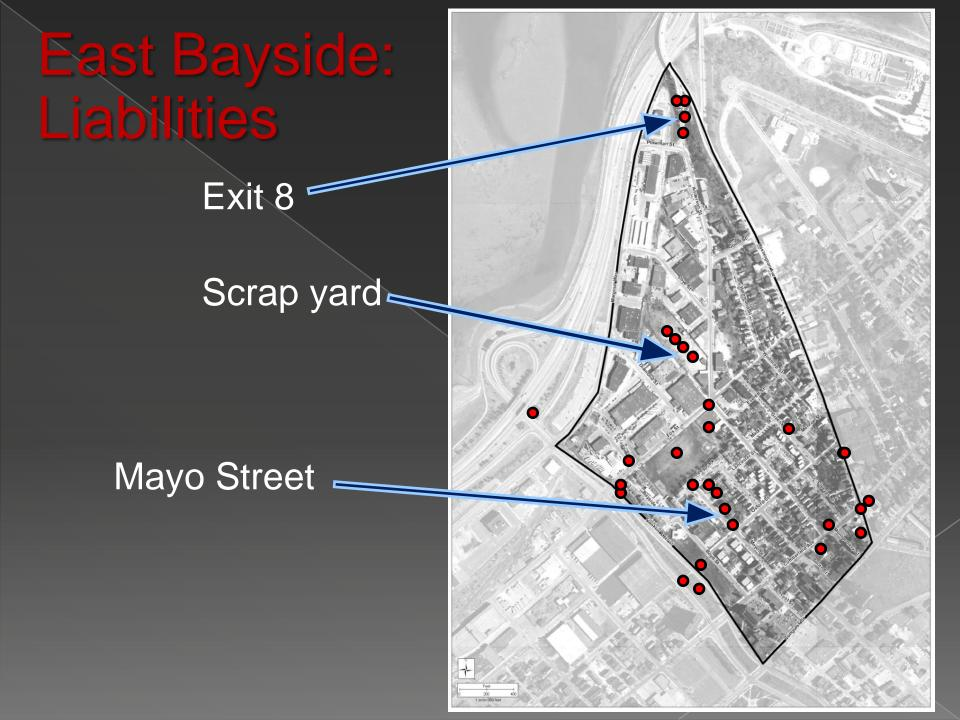


East Bayside: Assets

Fox Field 🥿

800

Congress Street businesses



EXERCISE 2:

mark destinations from EB and crossings of Franklin Arterial...



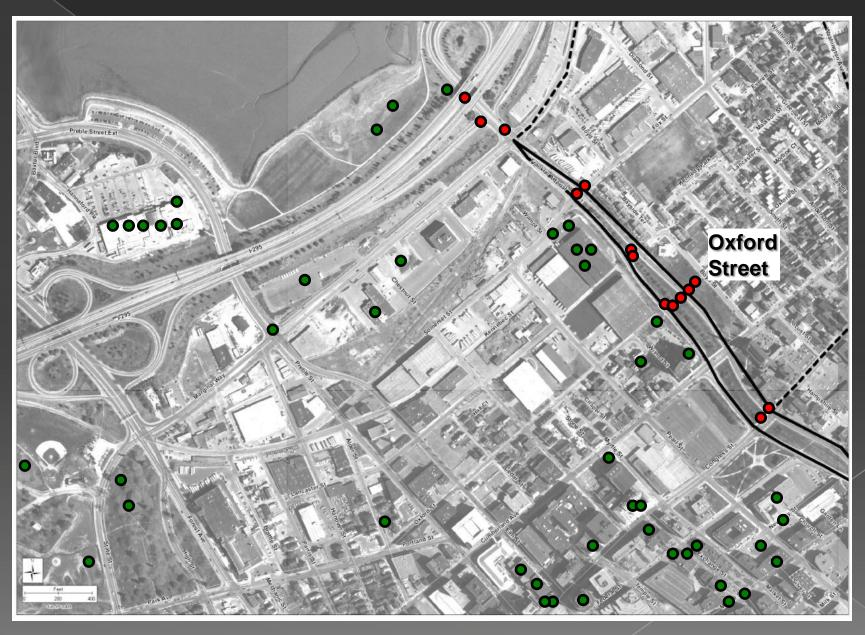




What could this become?




Franklin Arterial-Destinations and Crossings



...brainstorming visions for Franklin Arterial





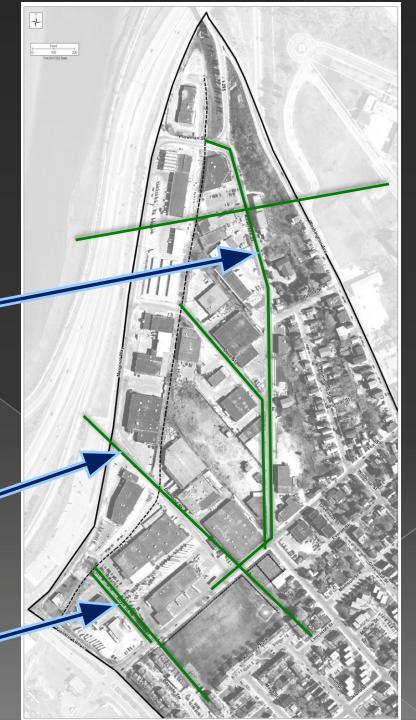
EXERCISE 3:

Bayside Trail Connections:

Anderson St.

Diamond St.









What could this become?





Brainstorming ideas for Fox Field...



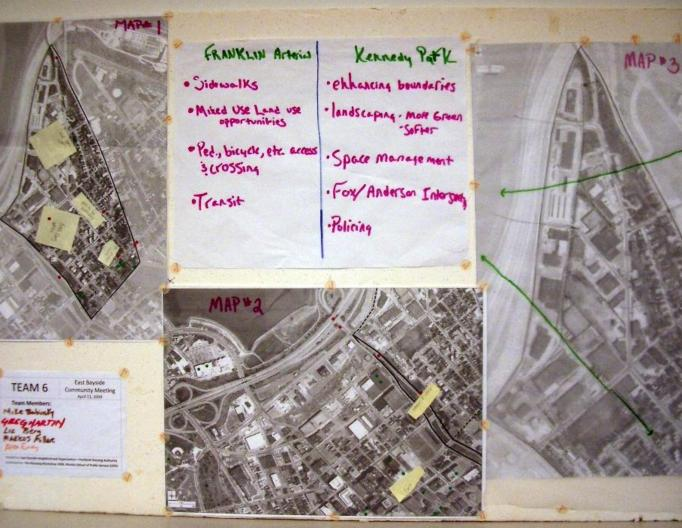


In summary...



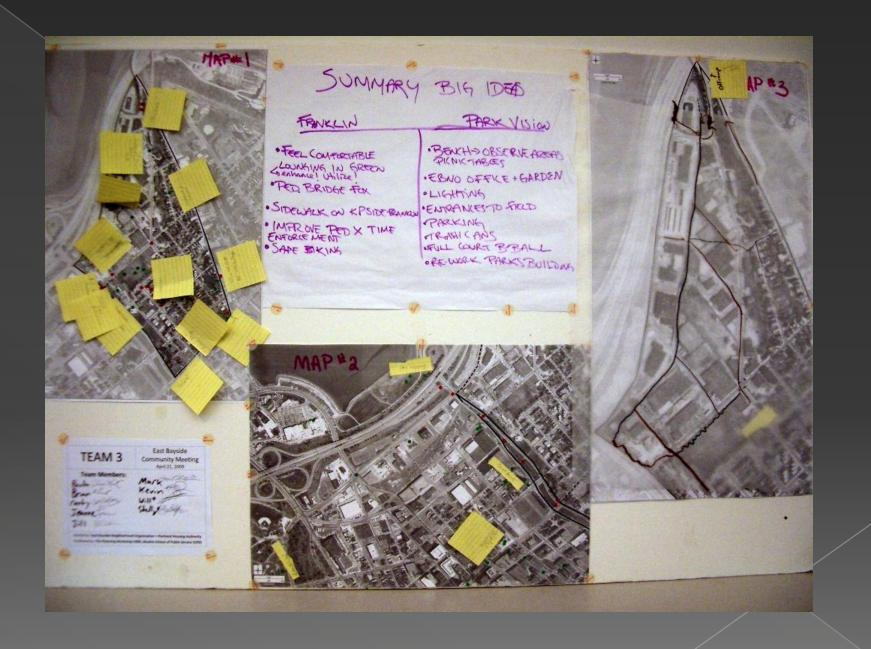


Freakler Transfer from: - Science State Schol Trapper Arris (Same Series Schol Harris Rack (Same Series Schol Science Science Science Sciences Science Science Science Sciences And in march to do Summery- Big 1300



TEAM 6 Tealer N Mile Babinty

HAP# ! MAP 3 Franklin -Usuable green - sidewalks both sides tbridges-desire Komedy-Park Obuma Sports Complex - practical physical improvements - integration - industrial - Ander son connection to trail Summary-Big ideas MAP*2 East Bayside Community Meeting April 11, 2009 TEAM 2 NARD NILLIS



Summary of Meeting at Portland High School May 8th,2009...

Brainstorming about Fox Field and the trail...

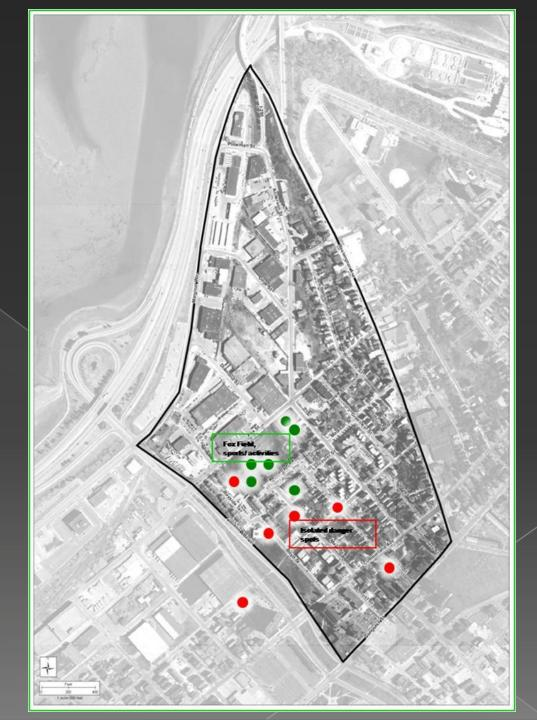








Portland High School assets and liabilities exercise:



Portland High School: Major Ideas for Improvement

Activities:

Full basketball court, seating along fox st. bbq Pit, picnic benches, practice soccer field

Safety:

Improve fence along Fox St., better side walk along: Fox St, Diamond St, Franklin Art, night lighting on fields

Aesthetics:


More trees, big sign for KP and Fox Field, more murals along Fox

Recommendations for the East Bayside Neighborhood





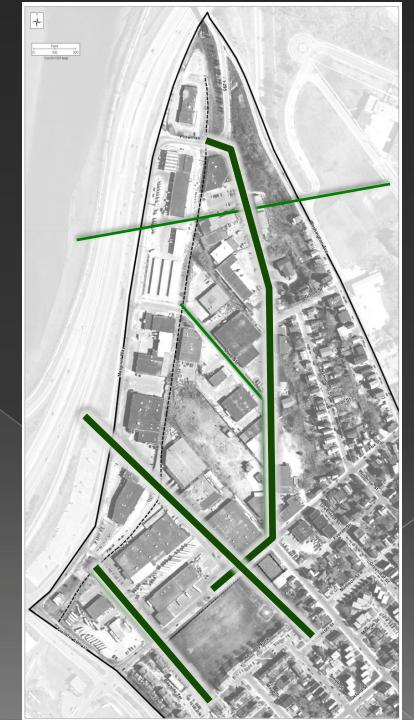
Portland Trail Extension












Mayo Street and parking lots



Franklin Arterial










Business district along Congress and Washington





Fox Field











