Form#P04

DISPLAY THIS CARD ON PRINCIPAL FRONTAGE OF WORK

Please Read Application And Notes, If Any, Attached	PERMIT		Tumber 041359
This is to certify thatRodway & Horodyski /	(signa:		187 N 1 2014
has permission to13_SF sign	. 02	27 F023001	UTYTERTIAN
provided that the person or person of the provisions of the Statutes the construction, maintenance at this department.	of laine and of the ances	of the City	nit shall comply with all of Portland regulating ne application on file in
Apply to Public Works for street line and grade if nature of work requires such information.	N fication inspect in must go and with a permit on procuble re this boding or a total tota	procured	cate of occupancy must be by owner before this build-rt thereof is occupied.

OTHER REQUIRED APPROVALS

Fire Dept. _ Health Dept. ___ Appeal Board Other _ Department Name

PENALTY FOR REMOVING THIS CARD

F post I hereb I have jurisdic	by certify that I am the overbeen authorized by the oction. In addition, if a penave the authority to enterpermit.	wner to make this applermit for work describe	CERTIFICA amed property, or that ication as his authorized in the application i	t the pro zed age s issued	Date: Doposed work int and I agree I, I certify that	s authorized by to conform to the code offic	all applicable laws cial's authorized repr	of this esentativ
F			Maj Minor Minor Maj Maj Minor	4	Denied		toby	109
F				ıм <u></u>	Denied		toby	ru:
F				ıм <u></u>	Denied		toby	rew:
F				ıм '4	Denied		toby	
F				IM 🗌				
F			Site vian			cu		
F			Site Plan		Approv	red her	Approved w/	Conditions
	False information may invocrmit and stop all work	andate a building	Subdivision		Interpretation		Approved	
3. Building permits are void if work is not started within six (6) months of the date of issuance.			Flood Zone		Conditional Use			iew
Se	Building permits do not in septic or electrical work.					Does Not Red		
F	Federal Rules.					Miscellaneous Do		
	This permit application do Applicant(s) from meeting		Shoreland		Variance		Not in Distric	
dmar		09/10/2004	Special Zone or Re	eviews	Zoni	ng Appeal	Historie Pres	ervation
Permit '	Taken By:	Date Applied For:	7		Zoning	g Approval		-
				Sign	nature:	21	Date:	
				Acti	on: Appro	ved X Appro	oved w/Conditions	Denied
13SF	sign .						Signature:	wy
1205								
							SIGN	2 She
							Use Group:	Type:
Thirtique Store					E DEPT:	_ Approved	NSPECTION:	
Past Use: Antique Store Proposed Use: Tea House and			d Foot Spa,13 SF sig		nit Fee: \$91.00	\$91	ŀ	
D4 II-		B 117			gns - Permane	Cost of Work:	CEO District:	<i>D</i>
Lessee/l	Buyer's Name	Phone:			nit Type:			Zone:
signary			Por	rtland				
	Business Name: Contractor Name:				tractor Address:	<u> </u>	Phone	
30 Cit		Rodway & Ho	orodyski		Box 874		i none.	
	on of Construction:	Owner Name:	5, Fax. (201) 014 C		er Address:		Phone:	
•	of Portland, Maine Congress Street, 04101	_	3, Fax: (207) 874-8	/161	04-1359	1	027 F02	

DATE

PHONE

RESPONSIBLE PERSON IN CHARGE OF WORK, TITLE

City of Portland,	Maine - Bu	uilding or Use Permit		Permit No:	Date Applied For:	CBL:
389 Congress Street	,04101 Tel	: (207) 874-8703, Fax: (2	207) 874-871 <u>6</u>	04-1359	09/10/2004	027 F023001
Location of Construction:	:	Owner Name:		Owner Address:	•	Phone:
30 City Ctr		Rodway & Horodyski		Po Box 874		
Business Name:		Contractor Name:	(Contractor Address:		Phone
		The Signery		299 Forest Avenue	Portland	(207) 879-7700
Lessee/Buyer's Name		Phone:	I	Permit Type:		-
			L	Signs - Permanent	t	
Proposed Use:		<u>'</u>	Proposed	Project Description:		
Tea House and Foot S	pa,13 SF sigi	1	13 SF s	sign		
			ĺ			
Dept: Historical	Status:	Not Applicable	Reviewer:	Deborah Andrews	s Approval D	ate:
Note:						Ok to Issue:
	~					
Dept: Zoning	Status:	Approved	Reviewer:	Marge Schmucka	d Approval D	
Note:						Ok to Issue:
Dept: Building	Status	Approved	Reviewer	Mike Nugent	Approval D	ate: 09/24/2004
Note:	piaius.	Арргочец	Reviewer.	Wire ragein	Approvarb	Ok to Issue:
11016.						OR to Issue.
Dept: Planning	Status:	Approved with Conditions	Reviewer:	Ethan Macomber	Approval Da	ate: 09/14/2004
Note:					• •	Ok to Issue: 🗹
1) Sign armature lag l	nolts shall be	mounted to brick mortar N	o drilling into b	rick or granite face	AC.	



Signage/Awning Permit Application

If you or the property owner owes real estate α personal property taxes or user charges on any property within the **City**, payment arrangements must be made before permits of any kind are accepted.

the Gity , payment analogements mast be made before permits of any kind are accepted.
Location/Address of Construction: 30 14 Center, PTCD, ME 04101
Total Square Footage of Proposed Structure ATTACHED Square Footage of Lot
Tax Assessor's Chart, Block & Lot Chart# Block# Lot# BULDG: \RODUXY + HORODYSK: Telephone: 172-08 BULINES O WILL: ROBETHA DIEVANDER
Lessee/Buyer's Name (If Applicable) RAIN MGL LLC d/b/a SOAK FOOT SANGUARY PTCD, ME 0410 1 Total s.f. of signage x \$2.00 per s.f. plus \$30.00/\$65.00 for H.D. signage = Total Fee: \$ Awning Fee = Cost Of Work: \$ Total Fee: \$ Total Fee: \$ Total Fee: \$
Current use:
If the location is currently vacant, what was prior use: ANTIQUE STORE
Approximately how long has it been vacant: 8-10 nm
Proposed use: TEAHOUSE + FOOT SPA
Project description: SIGNNOT - IDOOD STOLLATELLE
as Design shows (attached)
Contractor's name, address & telephone: Signary (Installed) Whom should we contact when the permit is ready: Roberton Neumanner Mailing address: 102 BEXSHIFE RD, PTCD, ME 04103
We will contact you by phone when the permit is ready. You must come in and pick up the permit and review the requirements before starting any work, with a Plan Reviewer. A STOP WORK ORDER will be issued and a \$100.00 fee if any work starts before the permit is picked up. PHONE: 772-0890
IF THE REQUIRED INFORMATION IS NOT INCLUDED IN THE SUBMISSIONS THE PERMIT WILL BE AUTOMATICALLY DENIED AT THE DISCRETION OF THE BUILDING/PLANNING DEPARTMENT. WE MAY REQUIRE ADDITIONAL INFORMATION IN ORDER TO APROVE THIS PERMIT.
Signature of applicant: 1 Column Dubillum Date: 9-10-2004

permit is issued.

PLEASE NOTE - OKIGINAL PERMIT REQUEST FOR AMICIANA
AWNING WAS THE WHALLIAM DY ETHERSTORIC PHOTOLOGICAL

NEW DESIGN-SUBMITTED HERE IN - HISTORIC PHOTOLOGICAL
SHALL NOW PREVAIL - I AM TOLOGICAL

SIGNAGE/AWNING PRE-APPLICATION QUESTIONNAIRE

PLEASE COMPLETE ALL INFORMATION

ADDRESS: 30 City Center, PTCD, ME 04101 ZONE: B-3
CBL:
SINGLE TENANT LOT? YES NO MULTITENANTLOT? YES NO MORE THAN ONE SIGN TOTAL WITH PROPOSED SIGN? YES NO
TENANT/ALLOCATED BUILDING SPACE FRONTAGE (FEET): Length: 18 Feet Height: 15 STORY of 3 Floor 3 Log 12/1
INFORMATION ON PROPOSED SIGN(S): FREESTANDING (e g., pole) SIGN? YES NO DIMENSIONS PROPOSED: 3 W X 4 4 4 4 4 5 5 5 6 5 6 6 6 6 6 6 6 6 6 6
INFORMATION ON ALREADY EXISTING AND PERMITTED SIGN(S): FREESTANDING (e.g., pole) SIGN? YES NO DIMENSIONS: BLDG. WALL SIGN(attached to bldg) ? YES NO DIMENSIONS: AWNING? YES NO DIMENSIONS. LOT FRONTAGE (FEET):
AWNING YES NO IS AWNING BACKLIT? YES NO
HEIGHT OF AWNING: DEPTH:
IS THERE ANY COMMUNICATION, MESSAGE, TRADEMARK OR SYMBOL ON IT? YES NO
IF YES, TOTAL S.F. OF PANELS WITH COMMUNICATIONS/MESSAGE/TRADEMARK/SYMBOL?s.f.
A SITE SKETCH AND BUILDING SKETCH SHOWING EXACTLY WHERE EXISTING AND NEW SIGNAGE IS LOCATED MUST BE PROVIDED. SKETCHES AND/OR PICTURES OF PROPOSED SIGNAGE ARE ALSO REQUIRED. SIGNATURE OF APPLICANT: Januar Januar Date: 9-10-2004
tenant langt L ***** FOR OFFICE USE ONLY ***** 10 x Z = 36 + WA

CHECKLIST FOR SIGN/AWNING APPLICATION

Applicants for a sign or awning permit are required to submit the following information to the Code Enforcement Office at the time of application:

	Certificate of Liability listing the City as additional insured if any portion of the sign abuts or encroaches on any public right of way, or can fall into any public right of way. Amount must equal \$400,000.00.
	Letter of permission from the owner indicating the permissions granted and the tenant/space building frontage.
Pltatos_	A sketch plan of lot, indicating location of buildings, driveways, and any abutting streets or rights of way, lengths of building frontages, street frontages, and all existing setbacks. <u>Indicate on the plan all existing: and proposed signs with their dimensions and specific locations. Be sure to include distance from the ground and building facade dimensions for any signage attached to a building:</u>
	A sketch or photo of any proposed sign(s) indicating content, dimensions, materials, source of illumination, and construction method, as well as specifics of installation/attachment.
	Certificate of Flammability required for awning or canopy at time of application.
MA_	UL# required for lighted signs at the time of Final Inspection. Failure to provide this information will invalidate the Sign Permit.
	Pre-Application Questionnaire completed and attached. Photos of existing signage attached.

Permit Fee for signage or awning-with-signage: \$30.00 plus \$2.00 per square foot of sign.

Permit Fee for awning-without-signage based on cost of work: \$30.00 for the first \$1,000.00, plus \$9.00 for each additional \$1,000.00.

Base Application Fee for any Historic District signage is \$65.00 instead of \$30.00

Sidewalk Signs

Design, Location, and Construction Standards

Quantity

One sign per establishment for each street frontage having a public entrance, provided that all dimension and location standards are met. When standards would not otherwise permit a sign, a sign may consist of multiple listings.

Sign Dimensions

Single Listing: Maximum width is 24 inches or such lesser width sufficient to retain $4 \frac{1}{2}$ feet of unobstructed sidewalk width perpendicular to major flows. Maximum height is 40 inches to top of sign in place. Minimum height is 30 inches to top of sign in place.

Multiple: Maximum width is 30 inches or such lesser width sufficient to retain $4 \frac{1}{2}$ feet of unobstructed sidewalk width perpendicular to major flows. Maximum height is 40 inches to top of sign in place. Minimum height is 30 inches to top of sign in place.

Location

Minimum distance between signs is 20 feet. Maximum distance of sign from public entrance of advertiser is 20 feet. The City may vary these distances for exceptional physical circumstances where public safety and streetscape aesthetics will be maintained. However, under no circumstances shall signs obstruct vehicular stops, benches, fire hydrants, or other street visual amenities. Signs shall be located near the curb rather than the building face.

Materials and Graphics

All signs shall be of an A-Frame type design, shall be constructed of durable, weather-resistant materials and finish, shall have no moving parts, and shall be non-electrified. All signs shall be maintained in a clean and original appearance. Sign materials, graphics, and finish shall be of a unified design and shall be compatible with the local streetscape. All signs shall have horizontal braces spanning each side of the sign to assure rigid support. Lettering shall be legible and consistent.

Sign Removal

All signs shall be removed when the business is closed or while any snow or ice exists on the walk within eight feet of the sign in any direction.


Insurance


No permit shall be issued unless the applicant has posted in advance with the City a Certificate of Liability listing the City as additional insured in the amount of \$400,000.00.

Enforcement

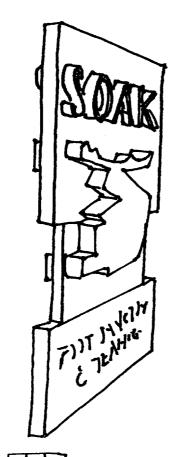
A sign may be removed after notice to the owner and the permit, if issued, may be revoked if the sign does not conform to the standards herein.

For a sidewalk sign permit, come to City Hall, 389 Congress Street, Room 315, with:
Certificate of Liability Insurance
Drawing of sign showing dimensions and design work Payment of \$30.00 plus \$2.00 per s.f. of signage. Complete application with pre-application questionnaire and checklist completed.
Complete application with pre-application questionnaire and checklist completed.





FOOT SANCTUARY G- TEAHOUSE



24"
3 LAYERS 3/4
INCH BOARD







RODWAY & HORODYSKI, P.A.

ATTORNEYS AT LAW 30 CITY CENTER PORTLAND, MAINE 04101

PETER E. RODWAY MAURA H. HORODYSKI P.O. BOX 874 PORTLAND, MAINE 04104 (207) 773-8449 FAX 773-8451

July **29,** 2004

City Inspectors Office City of Portland **389** Congress Street, 3rd Floor Portland, Maine 04 101

Re: Rain Management, L.L.C. d/b/a **SOAK**

To Whom It May Concern:

This letter is to confirm that **I** am the owner of **30** City Center and I have given Roberta Alexander, owner and operator of Rain Management, L.L.C., permission to have awning signage display at 30 City Center.

y truly your

Please feel free to contact me with any questions or concerns.

PER/kjw

	AC	<u>) (</u>	RI	CERTIFIC	CATE OF LIABI	LITY INS	SURA	NC	E	DATE (MM/DD/YYY) 07/29/2004
PRO	OUCE	R (207)		FAX (207)797-3838	THIS CER	TIFICATI	IS ISSI	UED AS A MATTER OF RIGHTS UPON THE CE	INFORMATION RTIFICATE
1				reet		ALTER TH	THIS CE IE COVE	RTIFICA RAGE A	TE DOES NOT AMEND FFORDED BY THE PO), EXTEND OR LICIES BELOW.
P	ort7	anc	1, M	04103		INSURERS				NAIC#
INSI				nagement LLC		INSURER A: P	eerles:	Insu	rance	
				erta Alexander		INSURER B:	·	ļ		
İ				kshire Rd nd, ME 04103		INSURER C		1		
l		PUI	Cla	10, ME 04103		INSURER D:		<u> </u>		
<u></u>	VER	٨٥٥				INCOMEN E.				
T A N P	HE PO NY RI IAY PI OLICI	DLIC EQU ERT,	IES O IREME AIN, T	NT, TERM OR CONDITION HE INSURANCE AFFORDE	LOW HAVE BEEN ISSUED TO THE N OF ANY CONTRACT OR OTHER E ED BY THE POLICIES DESCRIBED H AY HAVE BEEN REDUCED BY PAID	DOCUMENT WITH I BEREIN IS SUBJEC I CLAIMS,	RESPECT T TO ALL	TO WHIC THE TER	CH THIS CERTIFICATE MAY MS, EXCLUSIONS AND CO	BE ISSUED OR
INSR	ADD'L			YPE OF INSURANCE	POLICY NUMBER	POLICY EFFECTIVE DATE IMMUDONY)	POLICY E	PIRATION WODEY)	LEMIT	9
		GE		LIABILITY	CBP9865075	07/07/2004	07/07	/2005	EACH OCCURRENCE DAMAGE TO RENTED	\$ 1,000,000
		<u> </u>	—	ERCIAL GENERAL LIADILITY			Ì		CREMISES (FR occurence)	s 100,000
		<u> </u>	μ.,	LAIMS MADE X OCCUR				}	MED EXP (Ally one person) PERSONAL & ADV INJURY	\$ 5,000 \$ 1,000,000
A									GENERAL AGGREGATE	\$ 1,000,000 \$ 2,000,000
		GE	VI AGO	REGATE LIMIT APPLIES PER					PRODUCTS - COMPIOP AGG	3 2,000,000
		۲	POLI	PRO						2,000,000
		AUT	VANA	LE DABILITY					COMBINED SINGLE LIMIT (Ea accident)	s
			l	WNED AUTOS DULEU AUTOS					BODILY INJURY (Per parson)	s
				AUTOS OWNED AUTOS					BODILY INJURY (Per accident)	s
									PROPERTY DAMAGE (Per secident)	\$
		GA	RAGE L	ABILITY					AUTO ONLY - EA ACCIDENT	s
		Ш	ANY /	uto			[OTHER THAN EA ACC	5
	ļ						-		EACH OCCURRENCE	3
			OCCL	R CLAIMS MADE					AGGREGATE	. <u>.</u>
			0000							S
		\vdash	DEDU	CTIBLE						s
			RETE	NTION 5						\$
				ENSATION AND					WC SIATU- OTH-	
	ANY	PROF	RIETU	BILITY PUPARTNEW EXECUTIVE					E.L. EACH ACCIDENT	<u> </u>
				R EXCLUDED?					F. I. DISEASE - EA EMPLO	
	SPEC		ROVIS	der IONS below					E.L. DISEASE - POLICY LIMIT	3
	0,,,,	_,,								
DESC	RIPTIC	ON O	OPER	ATIONS / LOCATIONS / VEHICL	ES / EXCLUSIONS ADDED BY ENDORSEM	ENT / SPECIAL PROVI	SIONS		·	
ÇEF	RTIF	CAT	EH	LDER		CANCELLAT	ION			
						1	1		RIBED POLICIES BE CANCELLE	1
								-	SUING INSURER WILL ENDEAV	- 1
									THE CERTIFICATE HOLDER NA E SHALL IMPOSE NO OBLIGATI	1
	9	it	y of	Portland as Add	itional insured	3	i i		E SKALL IMPOSE NO UBLIGATI IS AGENTS OR REPRESENTAT	
				gress Street d, ME 04101		AUTHORIZED REP				
						R. Christo	pher M	aloney		
ACC)RD	25 (2	2001/	08)					©ACORD C	ORPORATION 1988

1000



业2920月

CITY OF PORTLAND, MAINE

Department of Building Inspections

Cost of Construction	Location of Work	Received from	١	
on §	30 City Ctr.	Koberka Hiskander		(), th 29 20 04

Cost of Construction \$_____

Permit Fee

100.00

(IL) ____ Plumbing (I5) ____ Electrical (I2) ____ Site Plan (U2)

CBL: 027 F 023

Total Collected \$ 10600

THIS IS NOT A PERMIT

No work is to be started until PERMIT CARD is actually posted upon the premises. Acceptance of fee is no guarantee that permit will be granted. PRESERVE THIS RECEIPT. In case permit cannot be granted the amount of the fee will be refunded upon return of the receipt less \$10.00 or 10% whichever is greater.

WHITE - Applicant's Copy
YELLOW - Office Copy
PINK - Permit Copy

Donne

Old Deried Permit the City, payment arrangements must be made before permits of any kind are accepted.

F-					
	City Ce	n	<u> </u>		
Total Square Footage of Proposed Struct	ture	Square Footo	age of Lot		
Tax Assessor's Chart, Block & Lot Chart# Block# Lot#		Romay ?	20		Telephone: 707- 772-0890
1	30 C	e, address & sexton Alexander, ME 00	LAUDER	per s. for H. Fee: S Awnii Work:	ng Fee = Cost Of
Current use: Telleritie		ı			
Ifthe location is currently vacant, what w	as prior use: _	Antique	7 Stop	<u>E</u> _	
Approximately how long has it been vac	ant: <u>6</u> -	8 min	5.		
		J			
Proposed use: TEMBUSE & Project description: AWNing WI	The na	MEYL	90		
Contractor's name, address & telephone	CARL 256	PEAD ST	+, LEH	Wit	to PURRISTA
Whom should we contact when the pern	nit is ready:(AFEL PL	CKUH	20	7-797-0100
Mailing address: LEAVITH & Par 256 READS	T.	i			
We will contact you by phone when the	ne 04/1	クラ v. You must co	ome in and	pick L	up the permit and
review the requirements before starting of	iny work, with	a Plan Review	er. A STOP	WORK	ORDER will be issued
and a \$100.00 fee if any work starts befor	e me permi is				2-0100 OR 22-0890
IF THE REQUIRED INFORMATION IS NOT INC DENIED AT THE DISCRETION OF THE BUILDIN INFORMATION IN ORDER TO APROVE THIS P	G/PLANNING	SUBMISSIONS T	HE PERMÍT V	VILL BE	AUTOMATICALLY
hereby certify that I am the Owner of record of the that I have been outhorized by the owner to make that I have this jurisdiction. In addition, if a permit for work epresentative shall have the authority to enter all and codes applicable to this permit.	his application as k described in this	his/her authorized application is isso	l agent. Lagre µed, Lcertify†he	ee to co at the C	onform to all applicable Code Official's authorized
Signature d applicant:	Alus	du	Date: 7	-2	7-04
T: : NOT				,	, , , , , ,

This is NOT a permit, you may not commence ANY work until the permit is issued.

I

SIGNAGE/AWNING PRE-APPLICATION QUESTIONNAIRE

PLEASE COMPLETE ALL INFORMATION

ADDRESS: 30 City Center, PTCD, MG 04101 ZONE
CBL:
SINGLETENANT LOT? YES NO MULTITENANT LOT YES NO MORE THAN ONE SIGN TOTAL WITH PROPOSED SIGN? YES NO MORE THAN ONE SIGN TOTAL WITH PROPOSED SIGN?
TENANT/ALLOCATED BUILDING SPACE FRONTAGE (FEET): Height: Story of
INFORMATION ON PROPOSED SIGN(S):
FREESTANDING (e.g., pole) SIGN? YESNO DIMENSIONS PROPOSED: 3 W X 4.4. [+
BLDG. WALL SIGN? (attached to bldg) YES NO DIMENSIONS PROPOSED: 7 x3 to (5 idea)
INFORMATION ON ALREADY EXISTING AND PERMITTED SIGN(S);
FREESTANDING (e.g., pole) SIGN? YES NO DIMENSIONS:
BLDG. WALL SIGN(attached to bldg)? YESNO DIMENSIONS:
AWNING? YES NO DIMENSIONS:
LOT FRONTAGE (FEET): 18 1/2"
LOT FRONTAGE (FEET): 18 1/2" Changed Design to wood. AWNING YES NO IS AWNING BACKLIT? YES NO WHORM
AWNING YES NO IS AWNING BACKLIT? YES NO WHORM
HEIGHT OF AWNING: 16" 385.
IS THERE ANY COMMUNICATION, MESSAGE, TRADEMARK OR SYMBOL ON IT? YES NO
IF YES, TOTAL S.F. OF PANELS WITH COMMUNICATIONS/MESSAGE/TRADEMARK/SYMBOL?s.f.
A SITE SKETCH AND BUILDING SKETCH SHOWING EXACTLY WHERE EXISTING AND NEW SIGNAGE IS LOCATED MUST BE PROVIDED. SKETCHES AND/OR PICTURES OF PROPOSED SIGNAGE ARE ALSO REQUIRED.
SIGNATURE OF APPLICANT: Talent Allandar DATE: , -27-04
• FOROFFICE USE ONLY••*•*

CHECKLIST FOR SIGN/AWNING APPLICATION

Applicants for a sign or awning permit are required to submit the following information to the Code Enforcement Office at the time of application:

	Certificate of Liability listing the City as additional insured or encroaches on any public right of way, or can fall into any Amount must equal \$400,000.00.	f any portion of the sign abuts public right of way.
	Letter of permission from the owner indicating the permission frontage.	ns granted and the tenant/space building
110105	A sketch plan of lot, indicating location of buildings, drivew way, lengths of building frontages, street frontages, and all all existing and proposed signs with their dimensions and distance from the ground and building facade dimensions.	existing setbacks. Indicate on the plan specific locations. Be sure to include
	A sketch or photo of any proposed sign(s) indicating conillumination, and construction method, as well as specifics	tent, dimensions, materials, source of of installation/attachment.
	Certificate of Flammability required for awning or canopy at	time of application.
MP	UL# required for lighted signs at the time of Final Inspect will invalidate the Sign Permit.	ion. Failure to provide this information
	Pre-Application Questionnaire completed and attached. Phc	os of existing signage attached.
	Permit Fee for signage or awning-w \$30.00 plus \$2.00 per square foo	
	Permit Fee for awning-without-signage is ba \$30.00 for the first \$1,000.00, plus \$9.00 for each	sed on cost of work: 1 additional \$1,000.00.
Bas	se Application Fee for any Historic District signa	e is \$65.00 instead of \$30.00

ACORE			CERTIFICATE OF LIABILITY INSURANCE							l	07/29/2004
PRODUCER (207)					THIS CERTIFICATE IS ISSUED AS A MATTER O						
Coastal Insi			1			ONLY AND CONFERS NO RIGHTS UPON THE HOLDER, THIS CERTIFICATE DOES NOT AME					IFICATE
		vton St							FFORDED BY THE PO		
Portland, M			3 04103			INSURERS AFFORDING C			OVERAGE		NAIC #
			nagement LLC			INSURER A: P	eerles	s Insu	rance		
1			berta Alexander			INSURCR 8:					
			kshire Rd			INSURER C					
		Portia	ard, ME 04103			INSURER D:		 		ļ	
<u> </u>			<u> </u>			INSURER E.					
	HE D	AGES	OR INSURANCE LISTED BE	LOW HAVE BEEN ISSUED TO THE	INS	URED NAMED A	BOVE FO	OR THE PO	DI ICY PERIOD INDICATED	D. NC	TWITHSTANDIN
1,	NV C	COUIREM	IFNT TERM OR CONDITION	N OF ANY CONTRACT OR OTHER DESCRIBED F		SUMENT WITH F	RESPECT	TO WHIC	:H THIS CERTIFICATE MA	YBE	ISSUED OR
F	OLIC	ES. AGG	REGATE LIMITS SHOWN M	AY HAVE BEEN REDUCED BY PAID	CL	AIMS.		INE TER	VIS, EXCEDSIONS AND CO	וטאונ	110143 01 30011
INSF	ADD'I		TYPE OF INSURANCE	POLICY NUMBER	PC	ATE (MM/DO/YY)	POLICY E	#BIBATION	, LIM	П5	
			LLUBILITY	CBP9865075	0	7/07/2004	07/07	/2005	EACH OCCURRENCE	§	1,000,000
		COV	INERCIAL GENERAL LINDILITY						DAMAGE TO RENTED PREMISES (En occurence)	<u> </u> 5_	100,000
]		(LAIMS MADE X OCCUR				}		MEB EXP (Any one person)	3	5,000
A								ĺ '	PERSONAL & AOV INJURY	\$	1,000,000 2,000,000
			GREGATE LIMIT APPLIES PER		ŀ				PRODUCTS - COMP/OF AGG	┥	2,000,000
		POL	PRO-						11.050015 00-11.07 1100	Ė	2,000,000
		H-1	NUTO		 				COMOINEO SINGLE LIMIT (Ea accident)	s	
		ALL	OWNED AUTOS	1					BODILY INJURY	s	
		5CH	EDULEU AUTOS						(Parperson)	Ľ	
	l	HIRE	AUTOS				'	'	GODILY INJURY	5	
		NON	WNED AUTOS						(Per accident)	,	
			<u> </u>						PROPERTY DAMAGE (Per scrident)	\$	
		GARAGE	ABILITY						AUTO ONLY. EA ACCIDENT	18	
	ļ	ANY	ито						OTHER THAN AUTO ONLY.	, —	
		<u> </u>	<u> </u>					<u></u>			
			MERELLA LIABILITY					}	EACH OCCURRENCE AGGREGATE	. . .	
		000	CLAIMS MADE			1	I	ŀ	AGGREGATE	5	
		DEDI	UCTIBLE			ŀ]	į		\$	
			ENTION S			}	1	ľ		S	
	WOR		ENSATION AND						WC SIATU- OTH-	<u></u>	
		OYERS' LA	BILITY RUPARTNEWEXECUTIVE			ļ		Ĺ	E.L. EACH ACCIDENT	<u>_S</u> _	
	ÚEFI	CER/MEMBI	R EXCLUDED?			1	1	-	F.I. DISEASE . EA EMPLOYEE		
	SPEC	describe un IAL PROVIS	IONS below		_				E.L. DISEASE - POLICY LIMIT	13_	
	OTHE	R									
								- 1			
DESI	PTIC	N OF OPE	TIONS / LOCATIONS / VEHIC	S / EXCLUSIONS ADDED BY ENDORSEME	ENT	SPECIAL PROVI	IONS				
			T								
							1				
			1				-				
		ŀ									
ÇEF	TIFI	CATE H	DLDER		 -	CANGELLATI					
					1	SHOULD ANY OF THE ABOVE DESCRIBED POLICIES BE CANCELLED BEFORE THE EXPIRATION DATE THEREOF, THE ISSUING INSURER WILL ENDEAVOR TO MAIL					
						DAYS WRITTEN NOTICE TO THE CERTIFICATE HOLDER NAMED TO THE LEFT.					
	,		Dortland as Add	itional inquesd		BUT FAILURE TO MAIL SUCH NOTICE SHALL IMPOSE NO OBLIGATION					
	:	389 Co	F Portland as Add Jaress Street	itional insuled		OF ANY KIND UPON THE INSURER. ITS AGENTS OR REPRESENT					
	P	ortla	igress Street id, ME <i>04101</i>		- 1	LUTHORIZED REPR			DICA		/]
					F	R. Christon	oher 4	aloney	V / <u>=\ </u>		
ACC	RD 2	25 (2001	(08)						©ACORD C	ORP	ORATION 1988
											-





