Form # P 04

## DISPLAY THIS CARD ON PRINCIPAL FRONTAGE OF WORK

**CITY OF PORTLAND** 

Please Read Application And Notes, If Any, Attached

## INCRECTION

Permit Number: 071446

This is to certify thatGILES RALPH W E &	KA LEEN C-ITS /Sunset Ridge C struct
has permission toReplace existing deck -	vith closed c
AT _37 MORNING ST	L 003 C013001
provided that the person or person of the provisions of the Statutes the construction, maintenance arthis department.	of mine and of the Commances of the City of Portland regulati
Apply to Public Works for street line and grade if nature of work requires such information.	ification of inspector must be en and voten permotion proced by the filding of th
OTHER REQUIRED APPROVALS Fire Dept. Health Dept.	
Appeal Board	- 10/1/2 PUL LOU
Other Department Name	Director - Buttoing & Inspection Services
PE	NALTY FOR REMOVING THIS CARD

City of Portland, N	Maine - Building or U	Jse Permi	t Application	Permit No:	Issue Date:	CBL:	
389 Congress Street,	04101 Tel: (207) 874-8	3703, Fax: (	(207) 874-8716	07-1446	12/10/0	003 C0 حرة	)13001
Location of Construction:	Owner Nam	ie:	C	Owner Address:	1 1 1	Phone:	
37 MORNING ST	GILES R.	ALPH WE	& KATHLEE	1400 LOWELL I	RD		
Business Name:	Contractor :	Name:	C	Contractor Address:		Phone	
	Sunset Ri	dge Construc	ction 1	PO Box 583 Oxf	ord	2076719:	557
Lessee/Buyer's Name	Phone:		P	ermit Type:			Zone:
				Alterations - Mu	lti Family		1 Kt
Past Use:	Proposed Us	<del>======</del>	1	Permit Fee:	Cost of Work:	CEO District:	7
3 unit Residential	3 unit Res	sidential - Re	place existing	\$200.00	\$17,250.0	0 1	-
		h enclosed d	· - L	FIRE DEPT:		SPECTION:	
				Ľ	Apploved	e Group: R-2	Type: 56
	· .		- ,	L	_ Denied .	,	•
1042 USO 3	residential de	wellin	mital	See Cons	structure		
Proposed Project Description	on:	<i>x</i>	<del>} =</del>				
Replace existing deck -			<b>u</b>	See Cons	CARR Sie	gnature:	
replace existing deek	With one look door			EDESTRIAN ACT		<del></del>	
				Action: Appro	ved _ Approve	ed w/Conditions	Denied
				Signature:		Date:	
Permit Taken By:	Date Applied For:			Zonino	Approval		
ldobson	11/19/2007			Zoning	Approvai		
<del></del>	otion does not preslude th	Spec	cial Zone or Reviews	S Zoni	ng Appeal	Historic Pres	servation
	ation does not preclude the meeting applicable State a			☐ Varianc		Not in Distri	ist or Landma
Federal Rules.	incering applicable state a		oreland	[_] Varianc	e	Not in Distri	ict or Landina
			-41 J	☐ Minnell		Door Not Bo	aguina Daviau
	o not include plumbing,	L We	etland	Miscella	aneous	Does Not Re	equire Review
septic or electrical			1.7		1.17		.t.
	re void if work is not start	<b>c</b> u	ood Zone	Conditi	onal Use	Requires Rev	view
	ths of the date of issuance may invalidate a building				4-4*	<b>A</b>	
permit and stop all	-	L Su	bdivision	Interpre	tation	Approved	
permit una stop un			DI.	<b> </b>			/C 1't'
	general designation of the second second	L Sit	e Plan	Approv	ed	Approved w/	/Conditions
		,,,,		,			
• • • • • • • • • • • • • • • • • • • •	1	Maj L	Minor MM	Denied		Denied	$\mathcal{A}$
<b>:</b>	: 1	OV	outconqui	773			//
:		Date:	2 1/2°	Date:		Date:	
•	4			<i>,</i> . (			
en e	and the second of the second o						
		C	ERTIFICATION	N			
	n the owner of record of the						
	by the owner to make this						
	, if a permit for work desc						
snall have the authority such permit.	to enter all areas covered	by such perm	nt at any reasonat	ole nour to enfor	te the provision	or the code(s) ap	opiicable to
saon permit.							
<del></del>							
SIGNATURE OF APPLICA	NT		ADDRESS	<del>-</del>	DATE	PHC	)NE
		<del></del>					
RESPONSIBLE PERSON IN	N CHARGE OF WORK, TITLE				DATE	PHO	INE

Cit	ty of Portland, Maine - Buil	ding or Use Permit	†		Permit No:	Date Applied For:	CBL:
	Congress Street, 04101 Tel: (2	•		716	07-1446	11/19/2007	003 C013001
	ation of Construction:	Owner Name:	<u> </u>		wner Address:		Phone:
3,	MORNING ST	GILES RALPH W E &	kathlee	: {1	400 LOWELL RD	)	
Bus	iness Name:	Contractor Name:		C	ontractor Address:		Phone
		Sunset Ridge Construc	tion	F	O Box 583 Oxford	d	(207) 671-9557
Less	see/Buyer's Name	Phone:			ermit Type:		
				L	Alterations - Multi	Family	
Pro	posed Use:				Project Description:		
3 u	init Residential - Replace existing d	leck - with enclosed dec	k Rej	place	e existing deck - wi	th enclosed deck	
							<del> </del>
ł		pproved with Condition	s <b>Review</b>	er:	Marge Schmuckal	Approval D	
ı	ote:						Ok to Issue:
1)	This permit is being approved on work. The existing footprint shall				ons shall require a	separate approval b	efore starting that
	•	•			1 11 12 4		11.4
(2)	Your present structure is legally nonly have one (1) year to replace it						
	of the above shall require that this						
	be the owner's responsibility to co						
3)	This property shall remain a three approval.	(3) family dwelling. An	y change of t	ise s	hall require a separ	rate permit applicati	on for review and
4)	This is NOT an approval for an ac	ditional dwelling unit.	You SHALL	NO	T add any addition	al kitchen equipmen	it including, but
<b> </b>	not limited to items such as stoves	•			•	* -	<b>C</b> ,
	ept: Building Status: A	pproved with Condition	s Review	er.	Chris Hanson	Approval Da	ate: 12/10/2007
1	ote: Needs to add sonotube under						Ok to Issue:
```	agreed to put in lvl CSH 12/1		, west carring	ocui	in to eng ivi or sum		OR to issue.
1)	Open risers are permitted, provide	ed that the opening between	een treads do	es no	ot pemit the passag	e of a 4" diameter s	phere.
2)	Frost protection must be installed	per the enclosed detail a	s discussed v	v/ow	ner/contractor.		
3)	As discussed during the review pro	ocess, ballusters must be	spaced with	less	than a 4" opening	between each.	
4)	Separate permits are required for a Separate plans may need to be sub						
5)	Fastener schedule per the IRC 200		•				
6)			ust be submi	tted 1	to this office.		
ĺ	Permit approved based on the plan					val information as a	grand on and as
' )	noted on plans.	is submitted and reviewe	ed w/owner/c	Onu	actor, with addition	iai imormation as ag	greed on and as
De	ept: Fire Status: A	pproved with Condition	s Review	er:	Capt Greg Cass	Approval Da	ate: 11/29/2007
No	ote:						Ok to Issue:
1)	All construction shall comply with	NFPA 101					
2)	The entire structure shall comply v	with NFPA 101 "Existin	g Apartments	s''			
	Compliance shall be insured prior				ncy.		

Location of Construction:	Owner Name:	Own	er Address:	Phone:
37 MORNING ST	GILES RALPH W E & K	ATHLEE   140	0 LOWELL RD	
Business Name:	Contractor Name:	Cont	ractor Address:	Phone
	Sunset Ridge Constructio	n PO	Box 583 Oxford	(207) 671-9557
Lessee/Buyer's Name	Phone:	Perm	nit Type:	<del></del>
		Alt	terations - Multi Family	

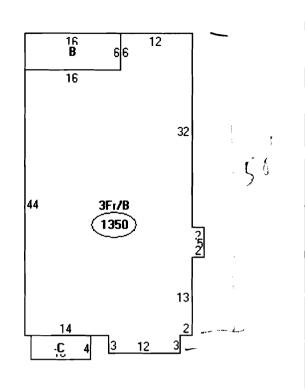
## General Building Permit Application

If you or the property owner owes real estate or personal property taxes or user charges on any

Location/Address of Construction: 3)	MORNING 3T DORTO te/Area Square Footage of Lot	PNA Me
Total Square Footage of Proposed Structu	Square Footage of Lot	
Tax Assessor's Chart, Block & Lot	Applicant *must be owner, Lessee or Bu	yer* Telephone:
Chart# Block# Lot#	Name RAPH Gibes	
2 6 12	Address/400 Lowell 2d	
3 4 ()	City, State & Zip Concord MA 017	y2
essee/DBA (If Applicable)	Owner (if different from Applicant)	Cost Of
	Name RAPA C. Kes	Work: \$ 17, 250
	Address/400 howell Rd	C of O Fee: \$
		Total Fee: \$ (1250)
	City, State & Zip  CmcRD Mr 01747	10tal ree: \$ (77.030)
urrent legal use (i.e. single family)	3 Family	
vacant, what was the previous use? roposed Specific use:	/	
property part of a subdivision?	If yes, please name	<del></del>
roject description:	and acceptance of the last	2222
NEO JAZIOU J	AN existing deck-	pen vell
ontractor's name: Sinset Ridie	Construction	
ddress: Po Box 583 - 14 D	(	5-14-3280
ity, State & Zip <u>DXFORP</u> Ma		Telephoner 538. 9104
The should we contact when the permit is		Telephone: 671. 9557
Tailing address: Po Box 583	1 Cacy	receptione.
	ion outlined on the applicable Check	
do so win result in	the automatic denial of your permit	• 
rder to be sure the City fully understands	the full scope of the project, the Planning and	Development Department
	ne issuance of a permit. For further information	
form and other applications visit the Insp	ections Division on-line at www.portlandmaine.go	
sion office, room 315 City Hall or call 874-87		
edy certify that I am the Owner of record of	the named property, or that the owner of record au	thorizes the proposed work and

that I have been authorized by the owner to make this application as his/her authorized agent. I agree to conform to all applicable laws of this jurisdiction. In addition, if a permit for work described in this application is issued, I certify that the Code Official's authorized representative shall have the authority to enter all areas covered by this permit at any reasonable hour to enforce the provisions of the codes applicable to this permit.

		•		_	• • • • • • • • • • • • • • • • • • •	
Signature:	$\cap$		Date:	11.19.07	•	
	This is not a p	perant; you may not	commence AN	Y work until the perm	it is issue	



B: 3s OP 96 sqft C: OFP 40 sqft

Descriptor/Area

A: 3Fr/B 1350 sqft



## REAL ESTATE ASSESSMENT RECORD—CITY OF PORTLAND, MAINE

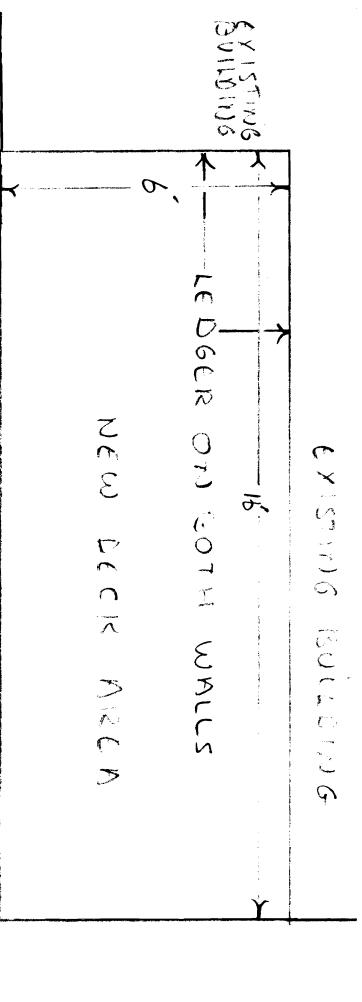
TARAPAYER ADDRESS AND DESCRIPTION  RECORD OF TAXPAYER  YEAR BOOK PAGE  TOTAL CALLE TO FRED A  37 MORNING ST  STILLETT FRED A  37 MORNING ST  POTAL TAXIBLE AND MATE  STREET  POTAL AND MATE  REAL ESTATE—PORTLAND ME ASSESSORS PLANS ON FILE IN ASSESSORS PLANS ON FILE	CURR. DESC.	LAND NO	s.	STI	REET	BLDG	. NO.	CARD NO.	DEVEL	OPMENT N	10.	AREA	DIST	ZON	E	HART	BLOCK		LOT	ä. ö.
RECORD OF TAXPAYER    RECORD OF TAXPAYER   VERY   TOPOGRAMY   MORPOYMENTS	DE					- and	_	OF					5			3				CURR.
		TAXPA	YER ADD	RESS AND	DESCRIP	PTION	.		RECORD C	F TAXPA	YER		YFAR	BOOK	PAGE					
STATE							-	<u> </u>					1	1 20010		_ <del> `</del> `				EMENTS
APPROVIDE STATE—PORTLAND ME ASSESSORS PLANS ON FILE IN ASSESSORS OFFICE CITY HALL PLAN 3-0-713 MORNING ST  #35-37 AREA 4000 SQ FT  LAND VALUE COMPUTATIONS AND SUMMARY  DOTAL VALUE LAND  OTAL VALUE LAND  OTAL VALUE LAND  OTAL VALUE LAND AND SULDINGS  SO FT TO-FROM CH. BLK. LOT  SO FT TO-FROM CH.	14	STT E	DE'N A				]-						-				,			
PORTLAND MAINE  REAL ESTATE PORTLAND ME ASSESSORS PLANS ON FILE IN ASSESSORS OFFICE  CITY HALL PLAN 3-C-13 MORNING ST  #35-37 AREA 4000 SQ FT  LAND VALUE COMPUTATIONS AND SUMMARY  ASSESSMENT RECORD NORTH WOODS WAVE  AND ASSESSMENT RECORD NORTH WOODS WAVE  FROM 10-0 25-2 100 25-2 100 25-2 100 25-2 100 25-2 100 25-2 100 25-2 100 25-2 100 25-2 100 25-2 100 25-2 100 25-2 100 25-2 100 25-2 100 25-2 100 25-2 100 25-2 100 25-2 100 25-2 100 25-2 100 25-2 100 25-2 100 25-2 100 25-2 100 25-2 100 25-2 100 25-2 100 25-2 100 25-2 100 25-2 100 25-2 100 25-2 100 25-2 100 25-2 100 25-2 100 25-2 100 25-2 100 25-2 100 25-2 100 25-2 100 25-2 100 25-2 100 25-2 100 25-2 100 25-2 100 25-2 100 25-2 100 25-2 100 25-2 100 25-2 100 25-2 100 25-2 100 25-2 100 25-2 100 25-2 100 25-2 100 25-2 100 25-2 100 25-2 100 25-2 100 25-2 100 25-2 100 25-2 100 25-2 100 25-2 100 25-2 100 25-2 100 25-2 100 25-2 100 25-2 100 25-2 100 25-2 100 25-2 100 25-2 100 25-2 100 25-2 100 25-2 100 25-2 100 25-2 100 25-2 100 25-2 100 25-2 100 25-2 100 25-2 100 25-2 100 25-2 100 25-2 100 25-2 100 25-2 100 25-2 100 25-2 100 25-2 100 25-2 100 25-2 100 25-2 100 25-2 100 25-2 100 25-2 100 25-2 100 25-2 100 25-2 100 25-2 100 25-2 100 25-2 100 25-2 100 25-2 100 25-2 100 25-2 100 25-2 100 25-2 100 25-2 100 25-2 100 25-2 100 25-2 100 25-2 100 25-2 100 25-2 100 25-2 100 25-2 100 25-2 100 25-2 100 25-2 100 25-2 100 25-2 100 25-2 100 25-2 100 25-2 100 25-2 100 25-2 100 25-2 100 25-2 100 25-2 100 25-2 100 25-2 100 25-2 100 25-2 100 25-2 100 25-2 100 25-2 100 25-2 100 25-2 100 25-2 100 25-2 100 25-2 100 25-2 100 25-2 100 25-2 100 25-2 100 25-2 100 25-2 100 25-2 100 25-2 100 25-2 100 25-2 100 25-2 100 25-2 100 25-2 100 25-2 100 25-2 100 25-2 100 25-2 100 25-2 100 25-2 100 25-2 100 25-2 100 25-2 100 25-2 100 25-2 100 25-2 100 25-2 100 25-2 100 25-2 100 25-2 100 2				•																
REAL ESTATE PORTLAND ME ASSESSORS PLANS ON FILE IN ASSESSORS OFFICE LTY HALL PLAN 3-0-73 MORNING ST #35-37 AREA 4000 SQ FT  LAND VALUE COMPUTATIONS AND SUMMARY  LAND VALUE LAND  OPTAL VALUE COMPUTATIONS AND SUMMARY  TOTAL VALUE COMPUTATIONS AND SUMMARY  LAND VALUE COMPUTATIONS AND SUMMARY  TOTAL VALUE COMPUTATIONS AND SUMMARY  LAND VALUE COMPUTATIONS AND SUMMARY  LAND VALUE COMPUTATIONS AND SUMMARY  TOTAL VALUE LAND AND BUILDINGS  TOTAL VALUE LAND AND BUILD													* .					-		
TOTAL VALUE LAND  OTAL VALUE LAND  OTAL VALUE LAND  OTAL VALUE CAND AND SUILDINGS  SO, FT. TO-FROM CH.  LAND VALUE CAND SUILDINGS  OTAL VALUE LAND AND BUILDINGS  SO, FT. TO-FROM CH.  LAND VALUE CAND SUILDINGS  OTAL VALUE CAND AND SUILDINGS  SO, FT. TO-FROM CH.  LAND VALUE COMPUTATIONS AND SUMMARY  ASSESSMENT RECORD NAMES  SO, FT. TO-FROM CH.  SO, FT. TO-FROM CH.  SO, FT. TO-FROM CH.  LAND VALUE COMPUTATIONS AND SUMMARY  TOTAL VALUE LAND  OTAL VALUE LAND  OTAL VALUE LAND  OTAL VALUE LAND  OTAL VALUE CAND AND BUILDINGS  SO, FT. TO-FROM CH.  LAND VALUE COMPUTATIONS AND SUMMARY  SO, FT. TO-FROM CH.  SO,	. 010		410 . 4 1 4400																	
PLANS ON FILE IN ASSESSORS OFFICE	REAL	ESTA	TE-PO	RTLAN	D ME	ASSESSOR	s l			•				<u> </u>		SWAM		<u> </u>		
SEMI-MEROYSO STATE  #35-37 AREA 4000 SQ FT    DIRT   DIRT	PLA	IS ON	FILE	IN AS	SESSO	RS OFFIC	F						+	L		PAVED		TV		
AREA 4000 SQ FT	CIT	HALL	PLAN	3-C-	13 MO	RNING ST	-						<del></del>	<u> </u>						
LAND VALUE COMPUTATIONS AND SUMMARY   LAND VALUE COMPUTATIONS AND SUMMARY   ASSESSMENT RECORD NORMAGE   OFFICE   193   19   FRONTAGE   OFFICE   193   19   FRONTAGE   OFFICE   193   19   OFFICE   193   19   OFFICE   193   19   OFFICE   193   19   OFFICE	#35.	-37 A	REA 4	000 S	QFT		_								ļ		INC ROVED			
LAND VALUE COMPUTATIONS AND SUMMARY   LAND VALUE COMPUTATIONS AND SUMMARY   ASSESSMENT RECORD NCREASE OFCREA   ORGANIZATION   ORGANIZA	••				•	4			•									1	DECLINING	
LAND VALUE COMPUTATIONS AND SUMMARY  LAND VALUE COMPUTATIONS AND SUMMARY  (NOTINGE DEPTH   DIVIT   DIV								•									1	TURE	WOODED	WASTE
## 10		LAND VA	LUE CO	OMPUTA	TIONS A	ND SUMMA	RY	1	LAND VA	LUE CO	OMPUTA	TIONS AN	ID SUMM.	ARY	<u></u>	<u>-</u>				
## 10	CONTAGE	DEPTH					10	FRONTAGE	DEBTU					1		LAND		725		
107AL VALUE LAND					T		15	- I KONTAGE	DEFIN	PRICE	FACTOR	PRICE	19	19		n BLDG9	3.			
	70	-	25 -	100	25 -	7000			<del>                                     </del>		-					TOTAL				
TOTAL VALUE LAND				† -	<u> </u>		<u> </u>				<u> </u>				——[,	LAND	J.	600		
CAND		<u> </u>	<u> </u>		1					<u> </u>	1	-				n n BLDGs		450		
CAND																TOTAL	. 7 4 6	<u> </u>		
TOTAL VALUE LAND OTAL VALUE BUILDINGS  SO. FI. TO-FROM CH.  SO. FI. TO-FROM CH.  BLK.  LOT  SO. FI. TO-FROM CH.  BLK.  LOT  LAND VALUE COMPUTATIONS AND SUMMARY  TOTAL VALUE LAND AND BUILDINGS  SO. FI. TO-FROM CH.  LAND VALUE COMPUTATIONS AND SUMMARY  TOTAL VALUE LAND  TOTAL VALUE BUILDINGS  TOTAL VALUE LAND  SO. FI. TO-FROM CH.  SO. FI. TO-FROM CH.  BLK.  LOT  SO. F		*												-	—  <sup>-</sup>	LAND				
TOTAL VALUE BUILDINGS						1400		— I———			•	<del></del>	• .			n BLDGs	s			
TOTAL VALUE LAND AND BUILDINGS   C 770     TOTAL VALUE LAND AND BUILDINGS   SQ. FT. TO-FROM CH.   BLK.   LOT   Sq. FT.						<del></del>						+		-		TOTAL				
SQ. FT. TO—FROM CH.   BLK.   LOT   SQ. FT. TO—FROM CH.   BLK.   LOT   TOTAL											·			1	<del>-</del>	LAND				
SQ. FT. TO—FROM CH. BLK. LOT  LAND VALUE COMPUTATIONS AND SUMMARY  PRICE FROM CH. BLK. LOT  SQ. FT. TO—FROM CH. BLK. LOT  TOTAL VALUE LAND  TOTAL VALUE BUILDINGS  TOTAL VALUE BUILDINGS  SQ. FT. TO—FROM CH. BLK. LOT  SQ. FT. TO—FROM CH. BLK.	OTAL V							TOTAL V						<u>.                                    </u>		n BLDG	5.			
LAND VALUE COMPUTATIONS AND SUMMARY  RONTAGE DEETH UNIT PRICE FACTOR PRICE 19 19 19 19 FRONTAGE DEPTH PRICE FACTOR PRICE 19 19 19 19 19 19 19 19 19 19 19 19 19								<del>     </del>							+	TOTAL				
NONTAGE   DEPTH   UNIT   DEPTH   FRONTFT.   19   19   FRONTAGE   DEPTH   PRICE   FACTOR   PRICE   19   19   19   TOTAL							DV									LAND				
NONTAGE   DEPTH   PRICE   FACTOR   PRICE   19   19   19   TOTAL		1				IND SOMMA	K i		1				30 MM	1		0 BLDG	5.			
SLOSS   TOTAL	RONTAGE	DEPTH				19	19	FRONTAGE	DEPTH				19	19		TOTAL				•
TOTAL VALUE LAND  TOTAL VALUE BUILDINGS  TOTAL VALUE BUILDINGS  TOTAL VALUE BUILDINGS  TOTAL VALUE LAND AND BUILDINGS  TOTAL VALUE LAND AND BUILDINGS  SQ. FT. TO—FROM CH. BLK. LOT  SQ. FT. TO—FROM CH. BLK. LOT  SQ. FT. TO—FROM CH. BLK. LOT  YEAR ORIG. COST  RENTAL /060  EXPENSE  YEAR U. S. R. S.  NET  TOTAL  TOTAL  LAND  BLDGS.  BLDGS.  TOTAL  LAND  BLDGS.  BLDGS.  BLDGS.  TOTAL  LAND  BLDGS.  BLDGS.  TOTAL				-			'			-	<u> </u>					LAND				
TOTAL VALUE LAND  TOTAL VALUE BUILDINGS  TOTAL VALUE LAND AND BUILDINGS  SQ. FT. TO—FROM CH. BLK. LOT  YEAR ORIG. COST  RENTAL /060  YEAR SALE PRICE  EXPENSE  NET									-		<u> </u>	+ +				0 BLDG	5.			
TOTAL VALUE LAND  TOTAL VALUE BUILDINGS  TOTAL VALUE LAND AND BUILDINGS  TOTAL  SQ. FT. TO—FROM CH. BLK. LOT  SQ. FT. TO—FROM CH. BLK. LOT  SQ. FT. TO—FROM CH. BLK. LOT  TOTAL  LAND  BLDGS.  TOTAL  LAND		1		1	<u> </u>						<u> </u>	<u>i                                    </u>			l_	TOTAL				
TOTAL VALUE LAND  TOTAL VALUE BUILDINGS  TOTAL VALUE BUILDINGS  TOTAL VALUE BUILDINGS  TOTAL VALUE LAND AND BUILDINGS  TOTAL  SQ. FT. TO—FROM CH. BLK. LOT  SQ. FT. TO—FROM CH. BLK. LOT  SQ. FT. TO—FROM CH. BLK. LOT  TOTAL  LAND  BLDGS.  TOTAL  LAND  WEAR ORIG. COST  RENTAL /060  EXPENSE  VEAR U. S. R. S.  NET				•		<u> </u>			*				_			LAND		* -		
TOTAL VALUE LAND  TOTAL VALUE BUILDINGS  TOTAL VALUE BUILDINGS  TOTAL VALUE LAND AND BUILDINGS  TOTAL VALUE LAND AND BUILDINGS  TOTAL VALUE LAND AND BUILDINGS  SQ. FT. TO—FROM CH. BLK. LOT  BLDGS.  TOTAL  LAND  DELOS.  TOTAL  TOTAL  TOTAL  TOTAL  TOTAL  TOTAL  TOTAL  TOTAL	_				<del></del> -		_							-		D BLDG	s			
TOTAL VALUE BUILDINGS  TOTAL VALUE BUILDINGS  TOTAL VALUE LAND AND BUILDINGS  TOTAL VALUE LAND AND BUILDINGS  TOTAL VALUE LAND AND BUILDINGS  TOTAL  SQ. FT. TO—FROM CH.  BLK. LOT  SQ. FT. TO—FROM CH.  BLK. LOT  SQ. FT. TO—FROM CH.  BLK. LOT  BLDGS.  TOTAL  LAND  BLDGS.  TOTAL  LAND  BLDGS.  TOTAL  VEAR  ORIG. COST  RENTAL /060  YEAR  SALE PRICE  EXPENSE  NET							<u> </u>					<del></del> +				TOTAL			<u> </u>	
TOTAL VALUE LAND AND BUILDINGS  TOTAL VALUE LAND AND BUILDINGS  TOTAL  SQ. FT. TO—FROM CH.  BLK. LOT  SQ. FT. TO—FROM CH.  BLK. LOT  SQ. FT. TO—FROM CH.  BLK. LOT  BLDGS.  TOTAL  LAND  BLDGS.  TOTAL  LAND  BLDGS.  TOTAL  LAND  BLDGS.  TOTAL  YEAR  ORIG. COST  RENTAL /060  EXPENSE  VYEAR  U. S. R. S.  NET	TOTAL V	ALUE LANI						TOTAL V	ALUE LAND	)						LAND				
SQ. FT. TO—FROM CH. BLK. LOT  BLDGS.  TOTAL  LAND  BLDGS.  TOTAL  LAND  LAND  LAND  LAND  LAND  LAND  LAND  LAND  LAND  BLDGS.  TOTAL  LAND  LAND  DBLDGS.  TOTAL  TOTAL  TOTAL  TOTAL	TOTAL V	ALUE BUIL	DINGS				<u> </u>	TOTAL V	ALUE BUIL	DINGS			<del></del>			0 BLDG	3.			
SQ. FT. TO—FROM CH.         BLK.         LOT         SQ. FT. TO—FROM CH.         BLK.         LOT         BLDGS.           YEAR         ORIG. COST         RENTAL /060         TOTAL         LAND         LAND         LAND         LAND         BLDGS.         DELOGS.         TOTAL	TOTAL V	ALUE LAND	AND BU	ILDINGS		<u> </u>	<u> </u>	TOTAL V	ALUE LAND	AND BU	ILDINGS		<del></del>			TOTAL				
YEAR ORIG. COST RENTAL /060  YEAR SALE PRICE EXPENSE  U. S. R. S. NET  DELOS.  TOTAL  LAND  BLDGS.  TOTAL  TOTAL		SQ. F	T. TO-FR	ом сн.	BLK	. LOT			SQ. F	T. TO-FR	ом сн.	BLK.	LOT			LAND				
YEAR SALE PRICE EXPENSE  U. S. R. S.  NET  LAND BLDGS. TOTAL		SQ. F	т. <b>Т</b> О-FR	ом сн.	BLK	. LOT			SQ. F	T. TO-FR	ом сн.	BLK.	LOT			0 BLDG	5.		<u> </u>	
YEAR SALE PRICE EXPENSE  U. S. R. S.  NET  LAND BLDGS. TOTAL	YEAR	OR	G. COST	•	ļ	RENTAL 10	60	·								TOTAL				<u>  ·                                     </u>
YEAR U. S. R. S. NET	VEAD		E DDICE			•										LAND		_		
I TOTAL			LFRICE			LAFENSE										Ø BLDG:	s.			
	YEAR	U. 1	s. R. S.	<u>.</u>		NET			.,yz = 0					***		TOTAL	_			

YEAR 1960 REVIEW JL 20.4. DOSCSINGAE	YEAR 19	0. 00.101.10	<u> </u>	- CAGEGER		3000	, C-AVER	RAGE; D	c,	/ST. :			- Fed		•
REVIEW AL														R FURN	,
20.4.2000000000000							_			3Rd. 3	<u> </u>		+ W#F	THE PHEN	•
JAE				CONSTRU	JCTI	0 N				SRA.	88 X/2				
		FOUNDAT	'ON	FLOOR C	CONST.		PLUN	BING			0 4/2	/	050		
		CONCRETE		TRIOL GOOM			BATHROOM	3	1					<u> </u>	
•		CONCRETE BLO	ск	STEEL JOIST			TOILET ROO	м							
		BRICK OR STON	IE	MILL TYPE			WATER CLOS	SET				<u> </u>			
	1	PIERS		REIN. CONCRE	TE		LAVATORY								
	<i></i>	CELLAR AREA	ULL 🗸	FLOOR F			KITCHEN SI	NK 3	V						
		_1/4 1/2	3/4		B   1   2	2   3	STD. WAT. H	HEAT 2				_			
		NO. CELLAR		CEMENT		Ш.	AUTO. WAT.	HEAT							
•		EXTERIOR	WALLS	EARTH		<u> </u>	ELECT. WAT	. syst.							
	, a ?	CLAPBOARDS		PINE	1/,		LAUNDRY TO	JBS					O M D // 7	ATIONS	
		WIDE SIDING		HARDWOOD	12/4	1/	NO PLUMBIN	NG						ATTONS	
	Me ( -	DROP SIDING		TERRAZZO						UNIT	1951				
	A Land Wall Cold	NO SHEATHING		TILE			TIL	ING		1304 s. F.	105	20			
	1 Complete V	WOOD SHINGLE	s				BATH FL. &	wcot.		s. F.					
	~ ~ ~ ~ ~ ~ ~ ~ ~ ~ ~ ~ ~ ~ ~ ~ ~ ~ ~	ASBES. SHINGL	.ES				TOILET FL.								
		STUCCO ON FR	AME	ATTIC FLR. &	STAIRS	]-		ITING			1 4	- 1			
		STUCCO ON TIL	.E	INTERIOR	FINIS	н	ELECTRIC			ADDITIONS	T 27	0			
		BRICK VENEER			B 1 2	2 3	NO LIGHTIN			13/8/849	+190	_  -			
		BRICK ON TILE		PINE	1	- V		ROOMS	-	BASEMENT					
<del></del>		SOLID BRICK		HARDWOOD	$\neg \top \top$	T- -	BSMT,	2ND 5		WALLS					
		STONE VENEER		PLASTER	100	<u> </u>	1ST 5	3RD S		ROOF					
<del>                                     </del>	<del>                                     </del>	CONC. OR CIND	BL.	NFINISHED		<b>⊤</b>  -		PANCY	_	ROOF		_  -			
		ASPH.	100	METAL CLG.		T -	SINGLE FAM				·	_			
3/24 99		TERRA COTTA					TWO FAMILY		_	FLOORS					
111111111111111111111111111111111111111	<del>╎┤╎╎╣╏</del> ╎┼┼┼┼┼┼┼┼┼┼┼	VITROLITE		RECREAT. POC	м	T  -	APARTMENT		V	ATTIC					
10	12 12 1 1 1 1 1 1 1 1 1 1 1 1 1 1 1 1 1	PLATE GLASS		FINISHED ATT	IC	T-]-	STORE			FINISH					
		INSULATION		FIREPLACE		<u> </u>	THEATRE								
<del>                                      </del>	<del>                                   </del>	WEATHERSTRIP	ł	HEAT	ING	_	HOTEL					-	_		
		ROOFII	NG	PIPELESS FUR		TTI-	OFFICES		<u> </u>	FIREPLACE	<del></del>				
		ASPH. SHINGLE	s	HOT AIR FURN		-  -	WAREHOUSE			HEATING	+32	0			
		WOOD SHINGLE	s	FORCED AIR F		-	COMM. GARA		-					_ !	
		ASBES, SHINGL		STEAM		7	GAS STATIO	<u> </u>	_	PLUMBING		-			
1 201	<u></u>	SLATE TIL		HOT WAT. OR	VAPOR	-	ECONOM	IC CLASS	<u></u>						
<del>                                     </del>	╒┧┟┼┼┇┼┼┼┧┼┾┼┼┼	METAL		NO HEATING		-	OVER BUILT			TILING	·				
		COMPOSITION				·[]-	UNDER BUIL		-		·	!-		1	
111111111111111111111111111111111111111		ROLL ROOFING		GAS BURNER			DT6-2-50		_	TOTAL	1/30	0			
		_		OIL BURNER			LD. 50	PD. C		FACT.+10	100	0			_
++++++++++++	<del></del>	INSULATION		STOKER			Ms.	ск.		REP. VAL.	1235				
<del>┤┧╞┤╎┤╎</del> ┠╎┼┼┼┼┼┼						s u	MMAR			BUILD					
		OCC, A		TYPE	GR.	AGE	E REMOD.	COND.		P. VAL. P.	_	. VAL.		SOUND VAL.	TAX VAL.
+++++++++++++++++++++++++++++++++++++++	┟┼┤┼╎┫╎┼┼┼┼┼┼┼┼┼┼┼	Apt. GAR	A 35/	FR	C	56		<i>Γ</i> -	12	350 5	02 6	180	10%	5560	3325
612		GAR	B 70/	FR 18X18	0	16	,	F				10	—E	2/0	125
Car Pch Lu			c .	101110	_	<b></b>		<b></b>					- c	~/0	125
+++++++++++++++++++++++++++++++++++++++	<del></del>				-	-							-( -		
		<u> </u>	D		-	-	_			_	_				
<del>                                      </del>	<del>                                     </del>					-	_						E		
<del>╀┧╏┩┩</del>	<del>▎▗▗▗▗▗▗</del> ▗ <del>▗</del> ▗ <del>▗</del> ▗ <del>▗</del>		F		_						}		F		
			G										G		
┾┼┽┼┼┼┼┼┼┼┼┼┼┼┼┼	<del>╒┋┋┋┋┋┋┋┋┋┋┋┋┋┋┋┋┋┋┋┋┋┋┋┋┋┋┋┋┋┋┋┋┋┋┋┋</del>	VEAR	1951		1		<u> </u>	<u> </u>	T		074: -:				2 1/
		YEAR	1921	_	_		_	_ _	-		OTAL BL	DGS.		5770	3 y 5 O
		TAX VAL.	340		-		_	XAT	19				19		
	<del>▎▕▕▕▕▕▕▕▕▕▕</del> ▞ <del>▍▎▍▍▋</del>	OLD VAL.		,									19		

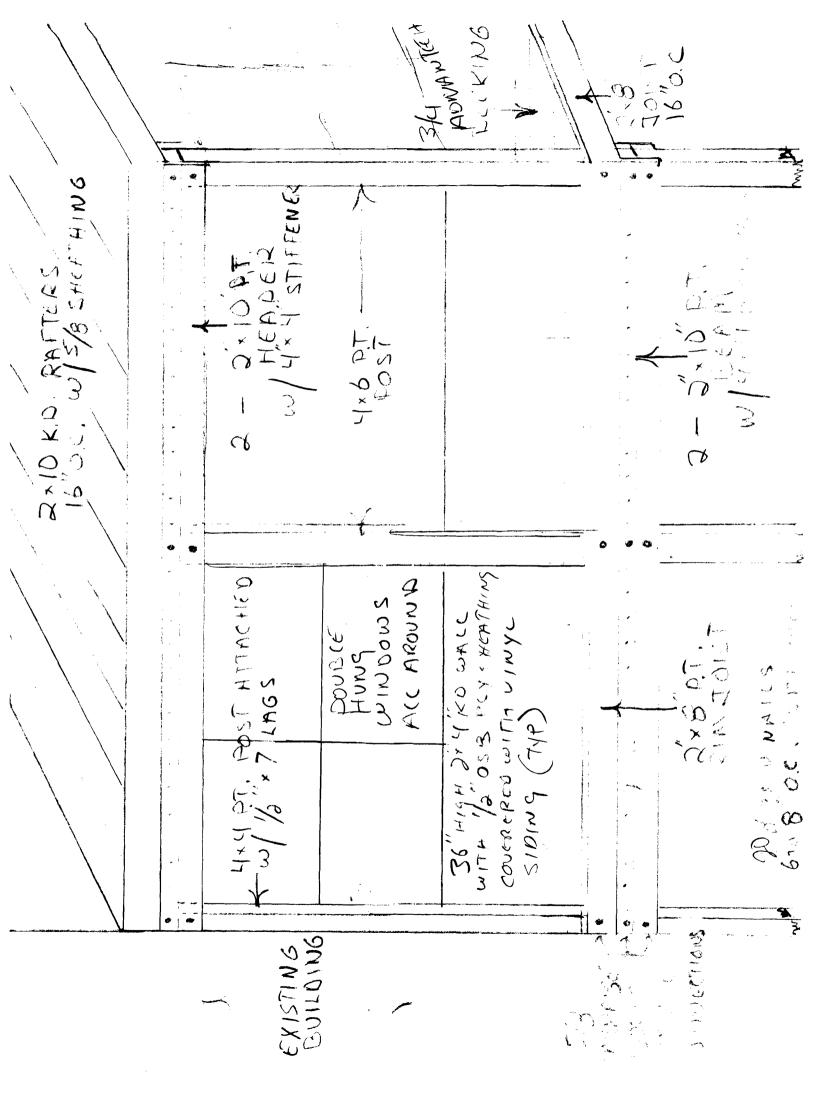
慧 Existing Veranda Proposed LOT LINE 9/ 28' FRONT 37 momin of St

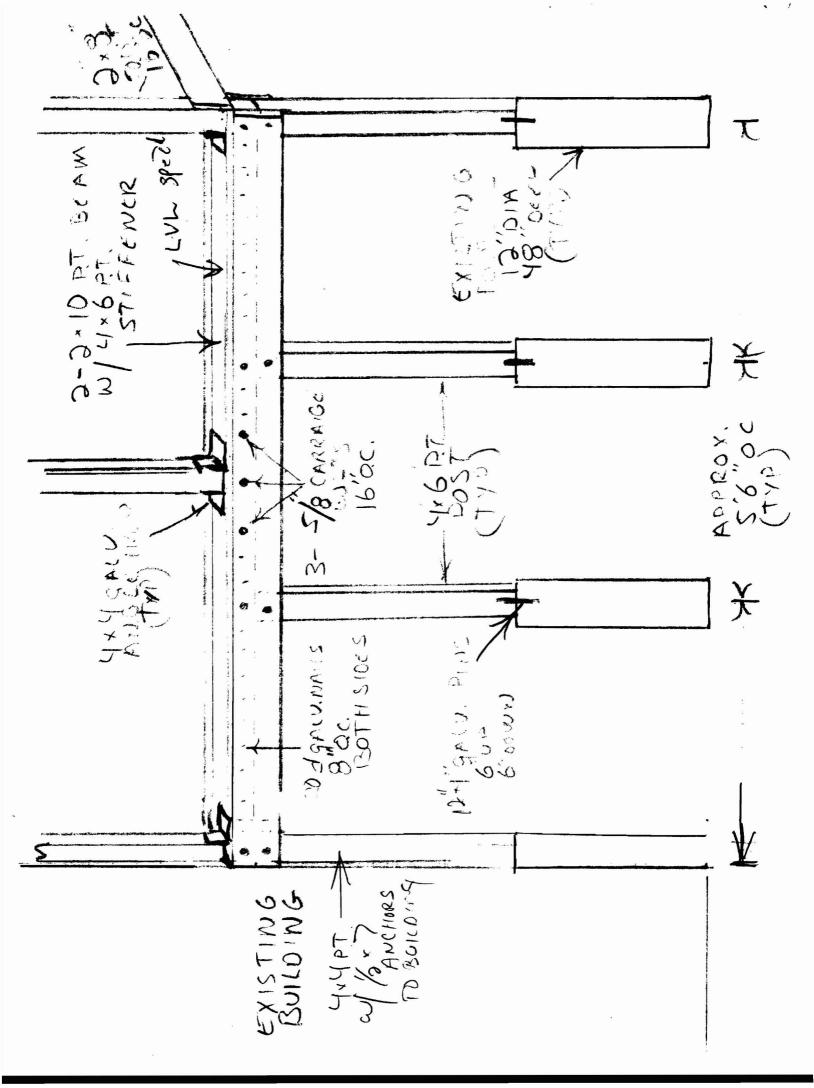
9/5/1934

37 MORENING 16" TO FONCE 16' EXISTING —28'6<sup>\*</sup>— 611219F



<b>ो</b>		> >	) > -	3	<u>.</u>
	•		•	0	70.





DOUBLE HUNG WINDOWS (ALL FLOORS) EXISTIP 16-EXISTING!